

			I	LITHOLOGIO Wig Mo		
STR	IE- ATI- PHIC IIT	GEOLOGIC UNIT	MAP SYMBOL	THICKNESS Feet (Meters)	LITHOLOGY	
		Wig Mountain	thrust fa	ault		
ΛΑ	Upper	Ochre Mountain Limestone	Мо	600+ (180+)		
MISSISSIPPIAN	Lower Lower	Woodman Formation	Mw	1000 (300)		
	Lo	Joana Limestone	Mj	300 (90)		Unconformity
DEVONIAN	. U.	Guilmette Formation	Dg	400–800 (120–250)		Devonian strata thinned near
DEVC	L. M.	Simonson Dol. & Sevy Dol.	Dss	100 (30)		Stansbury uplift - Light colored Unconformity
SILURIAN		Laketown Dolomite	SI	1800 (550)		- Thinner-bedded marker beds
ORD.	U.	Ely Springs Dolomite	Oes	300 (90)		Unconformity-
CAMBRIAN	Upper	Notch Peak Formation	€np	1000+ (300+)		Tooele arch

						/\
		North			C COLUMN and Sapphire Mount	ain
STR GRA	ME- RATI- PHIC NIT	GEOLOGIC UNIT	SYMBOL	THICKNESS Feet (Meters)	LITHOLOGY	
TERT.	Mio.	Rhyolite of Sapphire Mountain	Trs	450+ (140+)		8.2 Ma ⁴⁰ Ar/ ³⁹ Ar
		Not in co	ontact			
PIAN	Upper	Ochre Mountain Limestone	Мо	700+ (200+)		
MISSISSIPPIAN	Lower	Woodman Formation	Mw	785 (240)		
	Lo	Joana Limestone	Mj	315 (95)		Unconformity
	Upper			0400		Hanauer Formation*
DEVONIAN	e	Guilmette Formation	Dg	2180+ (660+)		Gilson Dolomite* Stromatoporoids Goshoot Formation*
	Middle	Simonson Dolomite	Dsi	1080+ (330+)		Engelmann Fm.*
		Buckhor	n fault		_	
<u>~</u>		Dunnanat				

*Local names of Staatz (1972) not used on this man

				G			DLOGIC CO						
STI GRA	TIME- STRATI- GRAPHIC UNIT GEOLOGIC UNIT MAP SYMBOL THICKNESS Feet (Meters) LITHOLOGY												
DEVON- IAN	M. & U.	Guilme	tte Formation?	D	g?	DCd	500+ (150+	-)					
			Faul	t									
DEVONIAN	Middle	Simor	nson Dolomite	D	si	DCd	500+ (150+	-)		Light, laminated			
DE	Lower	Sev	y Dolomite	D:	sy		250 (75)			dolomite			
SILUR- IAN		own Dolomite	S	SI	рЭО	500+ (150+	-)		Unconformity Cherty				
ORDO- VICIAN	Upper	Ely Sp	rings Dolomite	Oes			250 (75)		/ 0 / 0 /	— Light dolomite - Floride Mbr.			
OR	M. & L.	Pogo	onip Group	Op O€u			150+ (45+)		00000	Unconformity - Tooele arch			
			Faul	t									
			Peak Formation	€np	Спр		500+ (150+)			Cliffs			
		tion	upper part	Cou			200 (60)						
	Upper	Orr	Big Horse Limestone Member	€ob	n30		425 (130)	2300 (700)					
AMBRIAN	ח	Lamb Dolomite			€I P2Q		900 (275)	23		Upper - less resistant, rusty and pink weathering			
CA	Trippe Limestone						700 (215)			Less resistant and ledgy			
	Pierson Cove Formation				Срс		800+ (245+)			Locally dolomitized			
	1	<u> </u>							//				

TIM STR GRAI UN	ATI- PHIC	GEOLOGIC UNIT	THICKNESS Feet (Meters		LITHOLOGY
		Onaqui	fault		
		Manning Canyon Fm.	Mmc	20+ (6+)	
		Fau	ılt		
MISSISSIPPIAN	Upper	Great Blue Limestone	Mgb	1200+ (370+)	
			I	LITHOLOGIC	
TIM	1E- ATI-	GEOLOGIC	Γ.	Wildcat M	ountain
TIM STR GRAI UN	ATI- PHIC	GEOLOGIC UNIT	MAP SYMBOL		

LITHOLOGIC COLUMN

GEOLOGIC SYMBOLS

	Contact
G	Normal fault, concealed – Inferred principally from gravity data; bar and ball on down-thrown side
	High-angle fault – Dashed where approximately located, dotted where concealed; bar and ball and/or arrows indicate relative displacement if known
	Fault of unknown geometry or sense of displacement – Dashed where approximately located, dotted where concealed
	Thrust fault – Dashed where approximately located, dotted where concealed; teeth on upper plate
	Low-angle normal fault – Dotted where concealed; teeth on upper plate
	Lineament – From aerial photo interpretation
Trd	Igneous dike
_ × × ×	Igneous dike
	Axial trace of anticline – Dashed where approximately located, dotted where concealed; arrow shows plunge
·····	Axial trace of syncline – Dashed where approximately located, dotted where concealed; arrow shows plunge
	Shorelines of the Bonneville lake cycle –
В	Bonneville shoreline
P	Provo shoreline
s	Stansbury shoreline
r	Other regressive shoreline
	Channel systems of the Old River Bed delta (see text p. 4) –
	Exposed (eroded) - Center line, map unit Qasd
Oagd	Buried (uneroded) – Center line, map unit Qasd
Qagd	Gravel - Channel extent, map unit Qagd

Old River Bed delta ridge crest and beach ridge crest

Strike and dip of bedding (refer to index map for prior mapping sources) –

Inclined

Inclined approximate, approximate dip included where known

Inclined, photo-interpreted

Strike and dip of mineral foliation

Strike of steeply dipping joint from aerial photo interpretation

Sand and gravel pit

Adit

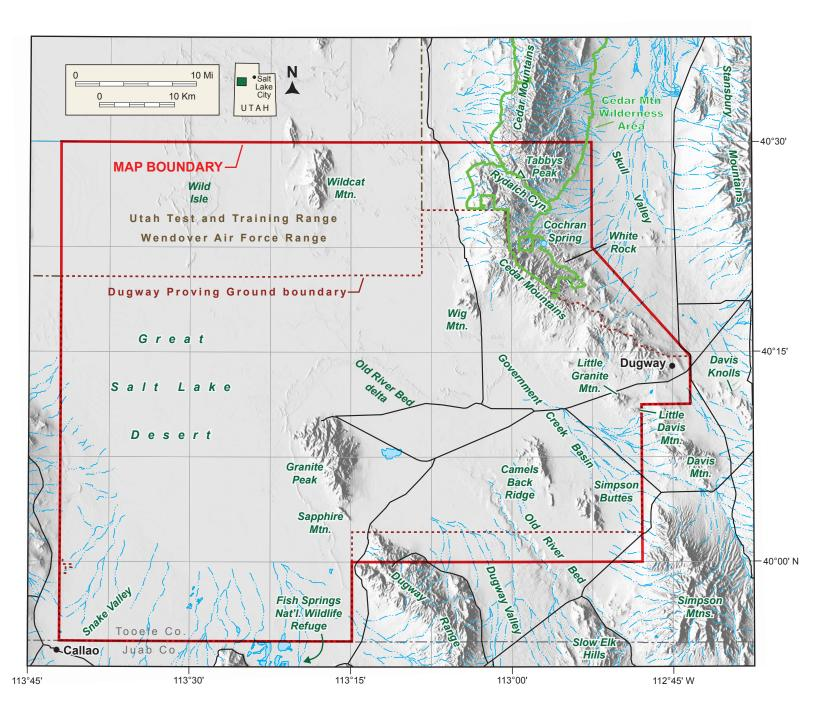
Shaft

□ Rock sample location and number for age and geochemical analyses (see tables 3 and 4, also Clark, 2015)
 △ Rock sample location and number for geochemical analysis (see Clark, 2015)
 ⓒ Fossil age sample location and number for age evaluation (see table 5)
 Qed/Qlf Indicates thin cover of the first unit overlying the second unit

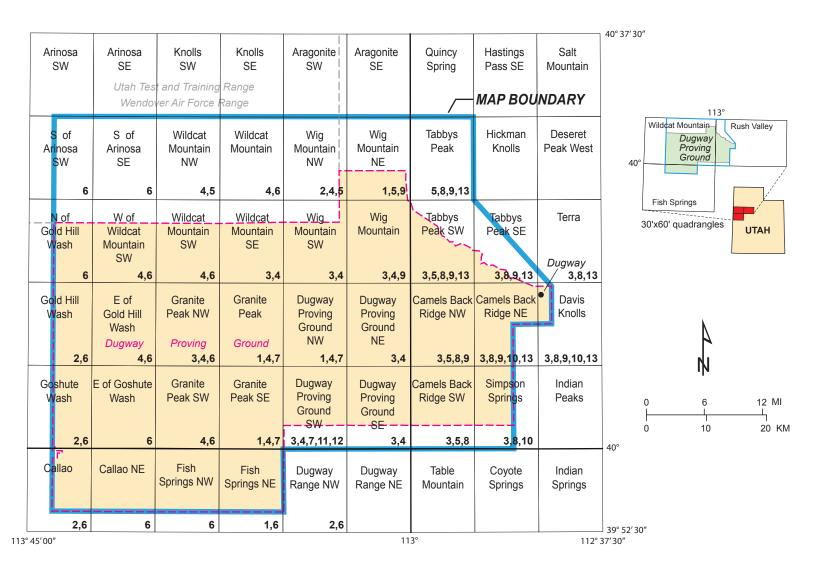
A——A' Line of cross section

LITHOLOGIC COLUMN Southern Cedar Mountains

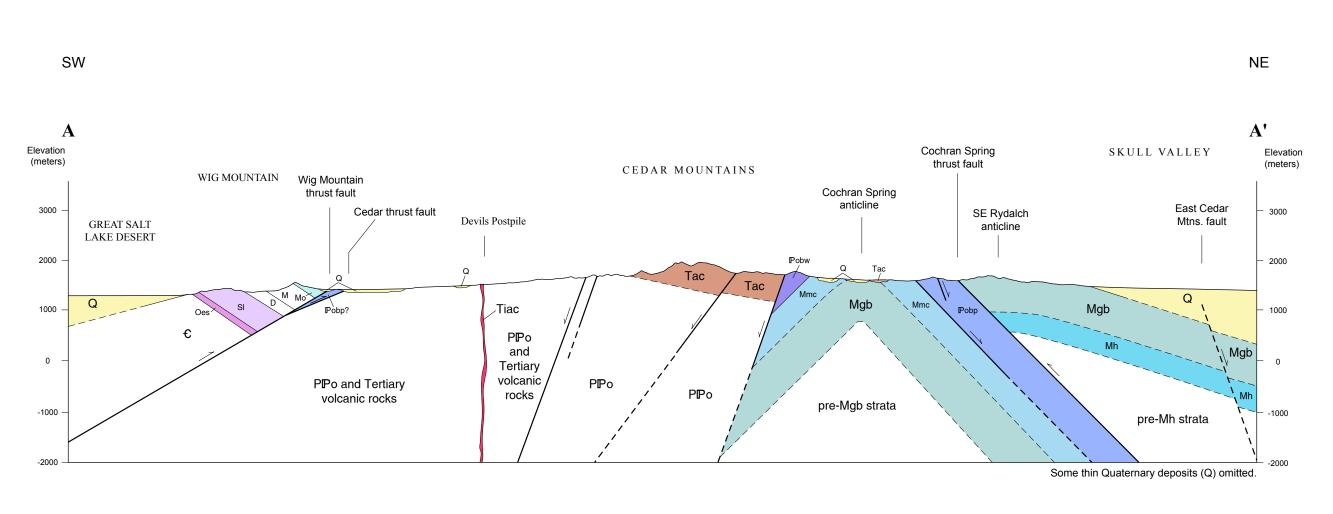
STR GRA	ME- ATI- PHIC NIT	GI	EOLOGIC UNIT	MAF SYMB(THICKNESS Feet (Meters)	LITHOLOGY	
TERTIARY	Eocene		Volcanic and dimentary rocks	see correlat char	ion	various		~38–42 Ma
		Ter	older tiary strata	Tso		12+ (4+)		Unconformity?
PERMIAN	Lower	Permian sandstone, limestone, and dolomite		Psl		2000+ (600+)		Unconformity - not exposed Parafusulina
PER	Lo		Freeman Peak and Curry Peak Forma- tions	Pofc	PPofm	3500 (1065)		Schwagerina "Worm trail" marking: Unconformity?
	Upper	Group	Bingham Mine Formation	Pobm		2700 (825)		Triticites
PENNSYLVANIAN	 	Oquirrh Group	Butterfield Peaks Formation	Pobp	Pobw	4150 (1265)		Cliffy near top Fusulina Beedeina Cyclic lithologic character Millerella Chaetetes
	Lower		West Canyon Limestone	Powc		500–800 (150–245)		
MISSISSIPPIAN	Upper	F	Manning Canyon ormation	Mmc		1500–2000 (450–600)		Interval of regional decollement
MISSISSIPPIAN	Upper	G Li	reat Blue imestone	Fault Mgb		2440+ (745+)		
		ŀ	Humbug ormation	Mh		1014+ (310+)		



Primary geographic features and boundaries associated with Dugway Proving Ground and adjacent areas.



- Index map showing primary sources of geologic mapping, 7.5' quadrangles, and 30' x 60' quadrangles.
- 1. Oviatt, C.G. (Kansas State University), 2006–2007, field and photogeologic mapping.
- 2. Oviatt, C.G. (Kansas State University), 2006–2007, photogeologic mapping.
- 3. Oviatt, C.G. (Kansas State University), and Clark, D.L. (Utah Geological Survey), 2006–2007, field and photogeologic mapping.
- 4. Page, D. (Desert Research Institute), 2006–2007, field and photogeologic mapping of Old River Bed delta channel systems.
- 5. Clark, D.L. (Utah Geological Survey), 2007–2008, field and photogeologic mapping.
- 6. Clark, D.L. (Utah Geological Survey), 2007–2008, photogeologic mapping.
- 7. Clark, D.L., Biek, R.F., Willis, G.C., Brown, K.D., Kuehne, P.A., Ehler, J.B., and Ege, C.L., 2009, Geologic map of the Granite Peak and Sapphire Mountain area, U.S. Army Dugway Proving Ground, Tooele County, Utah: Utah Geological Survey Map 238, scale 1:24,000, CD.
- 8. Clark, D.L., Kirby, S.M., and Oviatt, C.G., in review, Geologic map of the Rush Valley 30' x 60' quadrangle, Tooele, Utah and Salt Lake Counties, Utah: Utah Geological Survey Map, scale 1:62,500.
- 9. Maurer, R.E., 1970, Geology of the Cedar Mountains, Tooele County, Utah: Salt Lake City, University of Utah, Ph.D. dissertation, 184 p., 10 plates, scale 1:43,700.
- Moore, W.J., and Sorensen, M.L., 1977, Reconnaissance geologic map of northern Simpson Mountains, Davis Mountain, and adjacent areas, Tooele County, Utah: U.S. Geological Survey Miscellaneous Field Studies Map MF-905, 1 plate, scale 1:48,000.
- 11. Staatz, M.H., 1972, Geologic map of the Dugway Proving Ground SW quadrangle, Tooele County, Utah: U.S. Geological Survey Map GQ-992, 1 plate, scale 1:24,000.
- 12. Kelley, D.L., and Yambrick, R.A., 1988, Map showing wallrock alteration and geology of the Dugway mining district, northern Dugway Range, Tooele County, Utah: U.S. Geological Survey Miscellaneous Field Studies Map MF-2045, 1 plate, scale 1:12,000.
- 13. Sack, D., 1993, Quaternary geologic map of Skull Valley, Tooele County, Utah: Utah Geological Survey Map 150, 16 p., 1 plate, scale 1:100,000.



GEOLOGIC MAP OF DUGWAY PROVING GROUND AND ADJACENT AREAS, TOOELE COUNTY, UTAH

by Donald L. Clark, Charles G. Oviatt, and David Page





MAP 274DM
UTAH GEOLOGICAL SURVEY
a division of
UTAH DEPARTMENT OF NATURAL RESOURCES
2016

GEOLOGIC MAP OF DUGWAY PROVING GROUND AND ADJACENT AREAS, TOOELE COUNTY, UTAH

by Donald L. Clark 1, Charles G. Oviatt 2, and David Page 3

¹Utah Geological Survey, P.O. Box 146100, Salt Lake City, UT 84114-6100 ²Emeritus, Department of Geology, Kansas State University, Manhattan, KS 66506-3201 ³Desert Research Institute, 2215 Raggio Parkway, Reno, NV 89512

SCALE: 1:75,000

Cover photo: Southern margin of Cedar Mountains with view south of dune field and Camels Back Ridge in immediate background.

ISBN: 978-1-55791-912-0



MAP 274DM UTAH GEOLOGICAL SURVEY

a division of
UTAH DEPARTMENT OF NATURAL RESOURCES
2016

STATE OF UTAH

Gary R. Herbert, Governor

DEPARTMENT OF NATURAL RESOURCES

Michael Styler, Executive Director

UTAH GEOLOGICAL SURVEY

Richard G. Allis, Director

PUBLICATIONS

contact

Natural Resources Map & Bookstore 1594 W. North Temple Salt Lake City, UT 84114 telephone: 801-537-3320

toll-free: 1-888-UTAH MAP website: mapstore.utah.gov email: geostore@utah.gov

UTAH GEOLOGICAL SURVEY

contact

1594 W. North Temple, Suite 3110 Salt Lake City, UT 84114 telephone: 801-537-3300

website: geology.utah.gov

Although this product represent the work of professional scientists, the Utah Department of Natural Resources, Utah Geological Survey, makes no warranty, expressed or implied, regarding its suitability for a particular use, and does not guarantee accuracy or completeness of the data. The Utah Department of Natural Resources, Utah Geological Survey, shall not be liable under any circumstances for any direct, indirect, special, incidental, or consequential damages with respect to claims by users of this product. Geology intended for use at 1:75,000 scale.

This geologic map was funded by the Utah Geological Survey and the U.S. Geological Survey, National Cooperative Geologic Mapping Program through USGS STATEMAP award numbers 06HQAG0037, 07HQAG0141, and G09AC00152. The views and conclusions contained in this document are those of the authors and should not be interpreted as necessarily representing the official policies, either expressed or implied, of the U.S. Government.

CONTENTS

INTRODUCTION	1
GEOLOGIC OVERVIEW	1
NOTES ON STRATIGRAPHY	
NOTES ON STRUCTURE.	
NOTES ON RESOURCES.	
GEOLOGIC UNIT DESCRIPTIONS	
QUATERNARY SURFICIAL DEPOSITS	
Alluvial Deposits	
Spring Deposits	
Eolian Deposits	
Lacustrine Deposits (post Bonneville lake cycle)	
Lacustrine and Deltaic Deposits (Bonneville lake cycle)	
Colluvial Deposits	
Mass-Movement Deposits	
Mixed-Environment Deposits	
Human-Derived Deposits.	
Stacked-Unit Deposits	
TERTIARY ROCK UNITS	
JURASSIC TO NEOPROTEROZOIC? ROCK UNITS OF GRANITE PEAK	
PERMIAN TO MISSISSIPPIAN ROCK UNITS OF SOUTHERN CEDAR MOUNTAINS, WILDCAT MOUNTAIN,	
LITTLE DAVIS MOUNTAIN	
MISSISSIPPIAN TO CAMBRIAN ROCK UNITS OF NORTHERN DUGWAY RANGE, WIG MOUNTAIN,	>
CAMELS BACK RIDGE, SIMPSON BUTTES	10
ACKNOWLEDGMENTS	
REFERENCES	
PHOTO GALLERY	
FIGURES	
Figure 1. Primary geographic features associated with Dugway Proving Ground and adjacent areas	
Figure 2. Comparison of Oquirrh strata nomenclature and map units of the southern Cedar Mountains	. 13
Figure 3. Total alkali-silica classification plot for Tertiary dikes and volcanic rocks of the Granite Peak and Sapphire	
Mountain area	
Figure 4. Total alkali-silica plot for extrusive and intrusive rocks from southern Cedar Mountains and northern Dugway Range	
Figure 5. Total alkali-silica plot with field names for plutonic rocks of Granite Peak	. 15
TABLES	
IADLES	
Table 1. Ages and elevations of major shorelines of Lake Bonneville in Dugway Proving Ground and adjacent areas	15
Table 2. Radiocarbon ages from Dugway Proving Ground and adjacent areas	
Table 3. Summary of 40 Ar/39 Ar age analyses from Dugway Proving Ground and adjacent areas	17
Table 4. Summary of U-Pb zircon age analyses from Granite Peak	18
Table 5. Fossil identifications and ages from Dugway Proving Ground and adjacent areas.	
6	-

GEOLOGIC MAP OF DUGWAY PROVING GROUND AND ADJACENT AREAS, TOOELE COUNTY, UTAH

by Donald L. Clark, Charles G. Oviatt, and David Page

INTRODUCTION

In addition to this text booklet, the work product includes a geologic map (plate 1), explanation sheet (plate 2), photo gallery, and GIS geodatabase that includes geologic map data and PACES gravity dataset.

This geologic map encompasses the entirety of Dugway Proving Ground (DPG) and some adjacent areas on the northeast, north, and southeast (figure 1). The map covers the eastern two-thirds of the Wildcat Mountain 30' x 60' quadrangle, and smaller parts of the Rush Valley and Fish Springs 30' x 60' quadrangles, in Tooele County, northwest Utah (index map, plate 2). The map area lies in the eastern Basin and Range Province and encompasses the lower lying areas (basins) of the southern Great Salt Lake Desert, Government Creek Basin, and parts of other valleys, whereas ranges include the southern Cedar Mountains, Wildcat Mountain, Granite Peak (Mountain), northern Dugway Range, and a few other smaller mountains and ridges (figure 1; photo gallery).

In addition to the DPG area, we extended the map area to cover (1) part of the Utah Test and Training Range (aka Wendover Air Force Range) between the DPG boundary and 40° 30′ N. latitude, (2) the entire southern Cedar Mountains north to 40° 30′ N. latitude, including part of the Cedar Mountain Wilderness Area, and (3) the southeastern strip between DPG and 40° 00′ N. latitude. This additional area outside of DPG included military, federal, state, and private lands.

DPG is a U.S. Army facility covering approximately 800,000 acres (~3200 km²) and used for military testing and training operations. Although public access to DPG is restricted, scientists on the Utah Geological Survey (UGS) mapping team were allowed access for the geological and archeological investigations, except for Simpson Buttes, and some areas west of Wildcat Mountain and Granite Peak (leased by the U.S. Air Force). This project evolved from UGS geologic mapping of the Granite Peak and Sapphire Mountain area (Clark and others, 2009), and geologic/archeologic studies by the Desert Research Institute (see Oviatt and others, 2003; Page, 2008; Madsen and others, 2015). Also, our mapping coincided with hydrogeologic and environmental studies on DPG (Fitzmayer and others, 2004; Parsons, 2004, 2007a, 2007b, 2007c). Accurate geologic mapping is needed to plan development and protect resources.

Prior geologic mapping of the area primarily includes work by Stokes (1963), Maurer (1970), Staatz (1972), Moore and Sorensen (1977, 1979), Oviatt (1991), and Sack (1993). The primary sources of mapping are indicated on plate 2. We map much of the area in greater detail and spatial accuracy, map the Quaternary surficial deposits, and include new geochronologic, paleontologic, geochemical, and tectonic data to provide an updated view of the geology. Oviatt and Clark conducted field and photogeologic mapping on aerial photographs (1:40,000 scale, NAPP, 1998, black and white) and transferred geologic data to 1:24,000-scale paper orthophotoquadrangles in 2006– 08. We produced two open-file report maps (UGS OFR-501 and OFR-532) that have been superceded by this map. The eastern part of the map area was updated in 2010–11 during mapping of the Rush Valley 30' x 60' quadrangle (Clark and others, 2012, in review). Co-author Page contributed most of the Old River Bed delta channel mapping (also see Page, 2008; Madsen and others, 2015). Some digital mapping updates were done in 2012–14. The mapping was vectorized and largely compiled in CAD (VROne software) and converted to Arc-GIS. Kent Brown (UGS) compiled the GIS data. We selected a 1:75,000 map scale, rather than our typical 1:62,500 intermediate scale, so that plots of the map will fit on a standard 36-inch roll of paper.

GEOLOGIC OVERVIEW

Exposed bedrock map units range from Proterozoic? to Miocene in age and are extensively blanketed by Quaternary surficial deposits. A small area of Neoproterozoic? to Paleozoic? metasedimentary rocks of unclear protoliths is at the south end of Granite Peak. Paleozoic rocks cropping out in other ranges are about 27,000 feet (8230 m) thick, and are predominantly marine sedimentary strata (Cambrian through Lower Permian) deposited initially in basins, subsequently along a subsiding passive margin (miogeocline) (Hintze and Kowallis, 2009; Yonkee and Weil, 2011), and later in the Oquirrh basin (Chamberlin and Clark, 1973; Welsh and Bissell, 1979; Jordan and Douglass, 1980). Paleozoic strata were affected by the Tooele arch (Hintze, 1959), a structural upwarp that removed some Ordovician strata, and the Stansbury uplift (Rigby, 1959) that apparently depositionally thinned Devonian strata. Mapping and paleontologic data helped to update the Permian-Pennsylvanian Oquirrh Group to reflect the stratig-

raphy in the Oquirrh Mountains/Bingham mine. The map area straddles the hinterland metamorphic belt and the Sevier foldthrust belt, parts of the Cordilleran orogenic belt (Triassic to Eocene) (DeCelles, 2004). The age of the Granite Peak intrusion was long in doubt, but is now shown to be Late Jurassic (149 Ma) (Clark and others, 2009), similar to other granitic plutons in western Utah in the Newfoundland Mountains, and at Crater Island, Pilot Range, Gold Hill, and Notch Peak (Hintze and Kowallis, 2009; Miller and others, in preparation). This retroarc magmatism was associated with Jurassic deformation that included minor thrusting and folding in the hinterland area of western Utah, eastern Nevada, and central Idaho (Miller, 1991; DeCelles, 2004). The Sevier belt is an area of folds and thrust faults in central Utah to eastern Nevada that developed from the Early Cretaceous to Eocene (roughly 145 to 50 Ma) (DeCelles, 2004; DeCelles and Coogan, 2006; Yonkee and Weil, 2011). Typically brittle thrusts of the Sevier belt merge westward and downward with ductile shear zones associated with metamorphic rocks in the hinterland (Miller, 1991; Camilleri and others, 1997). Some of the westernmost exposed thrust faults in this part of the Sevier belt are present in the map area, including the Wig Mountain thrust, Cedar thrust, and Cochran Spring backthrust. However, the extent of these faults or others in the subsurface is not known. The Onaqui fault (Armin and Moore, 1981), also called the Faust fault by Tooker (1983) and Faust tear by Morris (1987), probably accommodated slip at the Manning Canyon decollement. Several Sevier-related oblique-slip faults and folds were mapped in the Cedar Mountains near Wildcat and Rydalch Canyons, Cochran Spring, and Post Hollow. Low-angle normal faults near Wide Hollow and the Buckhorn fault (Dugway Range) are likely related to subsequent extensional collapse of the Sevier belt (Eocene-Oligocene? in age) (see, for example, Constenius, 1996; Constenius and others, 2003).

Cenozoic volcanism related to the change in subduction regime swept from north to south across the western U.S. (Christiansen and McKee, 1978; Best and Christiansen, 1991). Tertiary volcanic rocks and intrusions in the map area are Eocene and Miocene. We obtained geochemical and geochronologic data on the southern Cedar Mountains volcanic field that show it is intermediate to silicic in composition and ranges from about 42 to 38 Ma in age. Older Tertiary sedimentary strata (unit Tso) are of Eocene age based on U-Pb zircon dating to the east (UGS & AtoZ, 2013). Basin and Range extension began about 20 Ma (Miocene) and continues to the present; it is characterized by distinctive topography and bimodal volcanism (see, for example, Best and others, 1980, 1989; Zoback, 1983; Christianson and Yeats, 1992; DeCelles, 2004; Christiansen and others, 2007a). Exhumation of Granite Peak occurred from about 15 to 5 Ma based on ⁴⁰Ar/³⁹Ar data (Clark and others, 2009). Numerous normal faults in the ranges and buried along the valley margins are related to the Cenozoic extensional regime. Some faults were delineated by gravity data, but basin geometry is largely unknown. Although Quaternary normal faults and scarps exist in northwest Utah (Barnhard and Dodge, 1988; Black and others, 2003), we found none exposed in the map area. The Great Salt Lake Desert forms an unusually large gap in otherwise relatively consistent spacing between ranges of the Basin and Range Province. The basins in northwest Utah were largely filled with deposits of the Miocene Salt Lake Formation, but no such deposits are exposed in the map area and their subsurface extent is presently unclear. Rhyolite dikes in Granite Peak and the Sapphire Mountain lava flow are Miocene (~8 Ma), related to a pulse of younger volcanism.

The extensive cover of Quaternary deposits is related largely to Lake Bonneville, as well as other depositional environments including alluvial, spring, eolian, colluvial, mass movement. Pleistocene Lake Bonneville was the youngest and deepest of several large pluvial lakes that developed in northern Utah (Oviatt and others, 1992; Oviatt, 2015). The lake generally increased in size (transgressive phase) from about 30,000 to 18,000 cal yr B.P. (table 1). Subsequently, during the Bonneville flood, the lake quickly fell from its greatest extent (Bonneville shoreline) to the Provo shoreline (18,000 to 15,000 cal yr B.P.), and the lake continued to regress until about 13,000 cal yr B.P., when it remained at low levels until the beginning of the Gilbert episode, about 12 ka (Oviatt and others, 1992, 2003; Godsey and others, 2011; Oviatt, 2015). The Gilbert episode peaked at about 11,600 cal yr B.P. (Oviatt, 2014), and subsequently the Great Salt Lake remained at altitudes similar to those of the modern average lake, far below DPG, with minor lake rises during wet intervals (Murchison, 1989; Oviatt, 2014). Evidence of Lake Bonneville is recorded in the lake deposits (mud, marl, sand, and gravel) and shoreline remnants including the Stansbury, Bonneville, and Provo shorelines. Although the Gilbert shoreline was mapped on DPG (on mudflats north of Granite Peak) by Currey (1982), no evidence was found of Gilbert deposits or shorelines (Oviatt and others, 2003; Madsen and others, 2015), and more work is needed at Wild Isle, just north of DPG (Oviatt, 2014). A basaltic ash from a local source (Pony Express ash) helps to constrain timing of the Lake Bonneville transgression prior to the formation of the Stansbury shoreline (Oviatt and others, 1994; Oviatt and Nash, 2014). A unique feature of the map area is the Old River Bed and associated delta complex. The Old River Bed is an abandoned river valley that extends northward onto DPG from the Old River Bed topographic threshold, at the northern edge of the Sevier Desert basin (about 30 miles [50 km] southeast of the southern boundary of DPG). The Old River Bed formed during the most recent episode of overflow from the Sevier basin (Lake Gunnison) to the Great Salt Lake Basin (Lake Bonneville) (Oviatt, 1987; Oviatt and others, 1994; Madsen and others, 2015). Where the river flowed out onto the flat basin floor, a delta formed with numerous distributary channels from about 13,000 to 10,000 cal yr B.P. (Oviatt and others, 2003). This delta complex was occupied by prehistoric humans that are the focus of the archeological studies (see, for example, Shaver, 1997; UGS, 2000; Madsen, 2001; Madsen and others, 2015). Additional distributary channels were observed on the mudflats southwest of the Old River Bed delta. The streams that formed these channels flowed northward from the Deep

Creek/Fish Springs area west of Granite Peak (see figure 3.3 in Madsen and others, 2015). These channels have not been studied in detail, so we do not include them herein. The widespread mud flats in the southern Great Salt Lake Desert are mapped as mixed eolian and alluvial deposits over fine-grained (offshore) Lake Bonneville and Great Salt Lake deposits. Holocene deposition is dominated by eolian and alluvial processes. Large sand sheets and dune fields occur on and around the margins of the southern Great Salt Lake Desert in the map area.

NOTES ON STRATIGRAPHY

For Devonian and Cambrian stratigraphic nomenclature of the northern Dugway Range, Wig Mountain, and Camels Back Ridge, we prefer to use regional stratigraphic names of Hintze (1980) and Hintze and Kowallis (2009), rather than local names of Staatz and Carr (1964) and Staatz (1972) from the Dugway Range.

Lithofacies changes occur in Mississippian rocks from the southern Cedar Mountains to Wig Mountain and the northern Dugway Range; these changes occur across the Wig Mountain thrust fault. Lithostratigraphy similar to the Dugway Range occurs in the northern Deep Creek Mountains (Nolan, 1935; Staatz and Carr, 1964; Robinson, 1993). Hence we use different nomenclature for this change from northeast (Great Blue Limestone and Humbug Formation) to southwest (Ochre Mountain Limestone and underlying Woodman Formation and Joana Limestone) (Gutschick and others, 1980; Sandberg and Gutschick, 1984).

We remapped Oquirrh strata in the southern Cedar Mountains to conform to the updated stratigraphy and nomenclature of the Oquirrh Mountains/Bingham mine area. Also refer to figure 2 for a comparison of Oquirrh strata between this map and that of Maurer (1970). Considering regional relations, and following Laes and others (1997), Constenius and others (2011), and Clark and others (2012), we combine Lower Permian (Wolfcampian) and Pennsylvanian formations within the Oquirrh Group; this nomenclature differs from previous formal terminology established in the Oquirrh Mountains (Welsh and James, 1961; Tooker and Roberts, 1970), which restricts the Oquirrh Group to strata of Pennsylvanian age. We mapped the Oquirrh strata on Wildcat Mountain as Oquirrh Group, undivided as we are not sure of the relationship to the Cedar and Grassy Mountains.

NOTES ON STRUCTURE

Previous structural interpretations are shown on geologic cross sections by others, including those by Geomatrix Consultants, Inc. (2001) across Skull Valley and adjacent areas, and by Budding and others (1984) who include two cross sections from the Deep Creek Mountains to the Cedar Mountains and two sections from the central part of the map area to the south and southeast.

Delineating thrust belt architecture was challenging considering disruption by Cenozoic faulting and concealment by basin fill deposits. We mapped the Cedar, Wig Mountain, and Cochran Spring thrust faults. We differ from Tooker's (1983) regional thrust interpretation by mapping the Wig Mountain thrust and the Onaqui fault separately rather than as parts of the Skull Valley thrust. In addition, the northern extent of the concealed Wah Wah-Frisco thrust may also extend into the area (see Morris, 1987), but may instead lie west of the northern Dugway Range rather than to the east (J.K. King, UGS, verbal communication, 2007). No decollement is needed around Granite Peak considering its rocks are Jurassic rather than Paleoproterozoic (see Morris, 1987). We reinterpret the Buckhorn fault as a low-angle normal fault rather than the thrust fault of Staatz (1972).

The map area may also include large-scale accommodation zones, which are essentially regional rupture barriers to normal-fault systems (Faulds and Varga, 1998). A significant transverse accommodation zone in the Basin and Range Province is indicated by Stewart (1998) and Faulds and Varga (1998); this zone trends roughly east-west on the south side of the southern Cedar Mountains volcanic field and extends west-northwest into Nevada. This zone may trend south and west of Granite Peak through the Ibapah intrusion, similar to the inferred tear fault of Morris (1987), or it may be associated with reactivation of the substantial structural discordance in Paleozoic strata in the northern Deep Creek Mountains (Nolan, 1935; Malan, 1989). Another transverse zone that cuts across the map area is discussed by Rowley (1998) and has various names, but trends from the Uinta Mountains southsouthwest to Gold Hill in the northern Deep Creek Mountains. This transverse zone contains many geophysical anomalies, similar fault trends, plutons, and major mining districts such as Park City, Bingham, Ophir, and Gold Hill.

Subsurface interpretations are hindered by the lack of deep exploration drill holes, limited geophysical data, and extensive cover of surficial deposits. There are no petroleum exploration wells and environmental/groundwater investigations did not determine the complete thickness of basin-fill deposits. Therefore, geophysical data were consulted to aid in structural interpretations (see, for example, Stein and others, 1989). Existing bouguer gravity data (Johnson and Cook, 1957; Cook and others, 1989; PACES, 2012) are relatively sparse in the map area because of the access restrictions. We relied largely on the PACES bouguer gravity data (included in the GIS database), and also basin depth data for the area from Saltus and Jachens (1995). A few concealed faults were mapped solely based on gravity gradients. Areas with gravity lows indicating grabens include Skull Valley, along Government Creek northeast of Camels Back Ridge, and north of the Dugway Range. Gravity highs are associated with range blocks/horsts in the southern Cedar Mountains, Little Granite Mountain-Little Davis Mountain area, Camels Back Ridge area, Granite Peak-Dugway Range, and northeast of Gold Hill. A broad gravity high extends northwest from Granite Peak across the Great Salt Lake Desert. A regional gravity

trend (decreasing) extends west of the gravity high through the Deep Creek Mountains and into Nevada. Aeromagnetic data are available (Stein and others, 1989), although of older vintage. No new data, however, were obtained for this project. Magnetic highs are associated with the southernmost Cedar Mountains, southwest of Wig Mountain, north and northwest of Granite Peak, in the Dugway Range, and possibly east of Wildcat Mountain. Also, a broad magnetic high extends northwest from the north end of Granite Peak. These highs are presumed to be associated with magnetic volcanic and plutonic rocks; some of these rocks are only present in the subsurface.

We include a geologic cross section that traverses Wig Mountain and the southern Cedar Mountains into Skull Valley (plate 2). We refrained from extending the section across the central and western parts of the map area due to the limited subsurface and geophysical data.

NOTES ON RESOURCES

Some of the key reports on water resources and hydrogeology in this part of the Great Basin include those by Hood and Waddell (1968), Bolke and Sumsion (1978), Stephens and Sumsion (1978), Gates and Druer (1981), Steiger and Freethy (2001), Fitzmayer and others (2004), Parsons (2004, 2007a, 2007b, 2007c), Rowley and others (2009), and Hurlow and others (2014). Geothermal resources are summarized by Blackett and Wakefield (2004) and further studies are ongoing by the UGS. Mineral resources and potential resources are summarized by Stein and others (1989) and Tripp and others (1989). Bullock (1976) reported on fluorite resources in Wildcat Mountain. DPG personnel reported that the consulting firm Kleinfelder was previously contracted to evaluate gravel resources.

GEOLOGIC UNIT DESCRIPTIONS

QUATERNARY SURFICIAL DEPOSITS

Alluvial Deposits

Qal Alluvial deposits (Holocene) – Primarily clay, silt, and sand with some gravel lenses, deposited by streams in channels and filling drainages; locally includes alluvial-fan, colluvial, and eolian deposits; thickness generally less than about 20 feet (6 m).

Qai Alluvial silt (Holocene to upper Pleistocene?) – Silt, clay, some sand, and minor gravel deposited by streams and sheet wash within former lagoonal areas related to Lake Bonneville shorelines at south and west margin of Cedar Mountains and on Wildcat Mountain; bottom of lagoonal basins may include some unexposed, thin, fine-grained lacustrine deposits; thickness less than about 40 feet (12 m).

Qafy Younger alluvial-fan deposits (Holocene to upper Pleistocene) – Poorly sorted gravel with sand, silt, and clay deposited by streams, debris flows, and flash floods on alluvial fans and in canyon and mountain valleys above the Bonneville shoreline; includes alluvium and colluvium in canyon and mountain valleys; may include small areas of eolian deposits and lacustrine fine-grained deposits below the Bonneville shoreline; may include small areas of older alluvial-fan deposits difficult to map at this scale; thickness variable, to 100 feet (30 m) or more.

Qafo Older alluvial-fan deposits (upper to middle? Pleistocene) – Deposits of higher-level, poorly sorted gravel with sand, silt, and clay that have been incised by younger alluvial deposits; present along the margin and interior valleys of the eastern Cedar Mountains; may locally include small areas of lacustrine or eolian deposits; thickness variable, to 100 feet (30 m) or more.

Channels associated with the Old River Bed delta are present on DPG. Two types of channel systems were mapped—younger sand channels (Qasd) and older gravel channels (Qagd), described below. We mapped only the main channels that were directly related to the Old River Bed delta, and depicted unit Qasd solely as lines, and unit Qagd as polygons. This channel mapping was simplified and modified somewhat from unpublished archeological survey reports prepared by the Desert Research Institute for the Directorate of Environmental Programs, U.S. Army DPG, and by Page (2008).

Qasd Alluvial sand of Old River Bed delta (lower Holocene to uppermost Pleistocene) - Sand and silt, locally with gravel, present in "exposed/eroded channels" (exposed due to deflation of mudflat surfaces) on mudflats north and west of Granite Peak, and in "buried/uneroded channels" (buried by eolian sand and silt) extending between the Old River Bed and the mudflats of the southern Great Salt Lake Desert; associated with alluvial gravel of Old River Bed delta (unit Qagd); probably related to continued Sevier-basin overflow and to groundwater discharge following the decline of Lake Bonneville; ages of 8800 to 11,400 14C yr B.P. (about 10,000 to 13,000 cal yr B.P.) (Oviatt and others, 2003; Madsen and others, 2015); thickness to about 3 feet (1 m).

Qagd Alluvial gravel of Old River Bed delta (upper Pleistocene) – Coarse sand and gravel, dominated by volcanic clasts, present in topographically inverted "gravel channels" on mudflats north of Granite Peak; these "gravel channels" have a distinct morphology—straight to curved, digitate, and with abrupt bulbous ends; associated with alluvial sand of Old River Bed delta (unit Qasd); formed by a river delta that originated as overflow from the Sevier basin along the Old River Bed during the late regressive

phases of Lake Bonneville, prior to 11,000 and after 12,500 ¹⁴C yr B.P. (about 13,000 to 14,600 cal yr B.P.) (Oviatt and others, 2003; Madsen and others, 2015); thickness to about 12 feet (4 m).

Spring Deposits

- Qsm Spring and marsh deposits (Holocene) Clay, silt, and sand that is locally organic-rich, calcareous, or saline; present in saturated (marshy) areas near springs along margins of mudflats; thickness undetermined.
- Qst Spring tufa (Holocene) Tufa present in mounds around hot springs northwest of Fish Springs at south border of map; area referred to as Wilson Health Springs on Fish Springs NW 7.5' quadrangle map; thickness undetermined.

Eolian Deposits

- Qes Eolian sheet-sand deposits (Holocene) Windblown sand and silt deposited as sheets rather than well-developed dunes; generally thin with no distinct bedding; mostly silty, well-sorted, fine-grained quartz sand; mapped along northern Snake Valley, east of Wildcat Mountain, and in two smaller areas; also commonly mapped as stacked units; may include local areas with some dune development; generally between 3 and 10 feet (1–3 m) thick.
- Qed Eolian dune-sand deposits (Holocene) Windblown sand and silt in well-developed dunes and dune fields; mostly fine-grained quartz sand and aggregates of clay, silt, and sand; present as parabolic, linear, dome, lunette, and shrub-coppice dunes (see Dean, 1976, 1978); larger dune fields may include a fringe of unmapped sheet sand; to 70 feet (20 m) thick.
- Qei Eolian silt (Holocene) Windblown silt mapped as stacked units Qei/Qal, Qei/Qac, and Qei/Qlf; see descriptions below.
- Qeg? Eolian gypsum deposits? (Holocene) Dunes probably composed of windblown gypsum grains on mudflats along western border of map area, not field checked due to access restrictions; Dean (1976, 1978) reported gypsum dunes in the Great Salt Lake Desert area; as much as 10 feet (3 m) thick.

Lacustrine Deposits (post Bonneville lake cycle)

Qpm Playa mud (Holocene to upper Pleistocene) – Laminated clay and silt, with minor sand, typically calcareous or saline; locally present east of Granite Peak and on mudflats at areas of local groundwater discharge; probably less than 20 feet (6 m) thick.

Lacustrine and Deltaic Deposits (Bonneville lake cycle)

Table 1 presents ages and elevations of Lake Bonneville shorelines in the map area. Shoreline elevation ranges were determined from 1:24,000-scale topographic maps. These elevations generally increase from south to north across the map area due to isostatic rebound. Crittenden (1963) and Currey (1982) provided regional data on shoreline elevations and rebound. The Pony Express ash, about 24 cal ka in age (Oviatt and Nash, 2014), was identified from two localities on Camels Back Ridge within Lake Bonneville deposits. Table 2 presents radiocarbon age data from DPG and adjacent areas.

- Odg Deltaic gravel (upper Pleistocene) Sand and gravel deposited near the mouth of the Sevier River in the Old River Bed area during the Bonneville lake cycle; well-sorted pebbly sand containing volcanic and sedimentary pebbles; cross-bedded to very thick bedded; regressive deposits were locally reworked by waves into a thin sheet with delta ridge crests; to 50 feet (15 m) thick.
- Qlg Lacustrine gravel (upper Pleistocene) Sandy gravel to boulders composed of locally derived rock fragments deposited in shore zones of Lake Bonneville; locally tufa-cemented and draped on bedrock; thickness variable, to 100 feet (30 m) or more.
- Qls Lacustrine sand (upper Pleistocene) Sand and silt deposited by regressive phase of Lake Bonneville; thickness to 100 feet (30 m) or more.
- Qlf Lacustrine fine-grained deposits (upper Pleistocene) Sand, silt, marl, and calcareous clay of Lake Bonneville; thinly to very thick bedded; locally includes the white marl of Gilbert (1890) and sand, silt and clay deposited at the margin of Lake Bonneville by a river flowing north from the Sevier basin during the transgressive phase (the Yellow Clay of Gilbert, 1890) and the regressive phase; thickness to 100 feet (30 m) or more.
- Qlt Lacustrine tufa (upper Pleistocene) Two areas of carbonate rock deposited at the shore of Lake Bonneville on bedrock outliers west of Cedar Mountains; some unmapped Qlt also present on Wildcat Mountain; thickness to 40 feet (12 m).

Colluvial Deposits

Qc Colluvial deposits (Holocene to upper Pleistocene)

- Fine-grained to coarse detritus derived from local bedrock; commonly includes talus in upper parts of deposits; may locally include lacustrine, alluvial, or eolian deposits; mapped more commonly on Granite Peak and northern Dugway Range than elsewhere; 0 to 20 feet (6 m) thick.

Mass-Movement Deposits

Qmtc Talus and colluvial deposits (Holocene to upper Pleistocene) – Mixed talus and colluvium locally present on steeper slopes of Tabbys Peak, on west side of Cedar Mountains, and on Camels Back Ridge; 0 to 15 feet (5 m) thick.

Mixed-Environment Deposits

Qla Lacustrine and alluvial deposits, undivided (Holocene to upper Pleistocene) – Mixed and reworked, gravelly lacustrine and alluvial deposits on piedmont slopes; includes pre-Bonneville alluvial fans etched by waves in Lake Bonneville, and thin alluvial-fan deposits overlying fine to coarse-grained lake sediments; grades from pebbly sand and silt to sandy pebble gravel; locally includes areas of thicker alluvial-fan deposits in western Skull Valley and west of Simpson Mountains; thickness locally exceeds 30 feet (10 m).

Qac Alluvial and colluvial deposits, undivided (Holocene to upper Pleistocene) – Primarily gravel, with sand, silt, and clay; form aprons of small alluvial-fan and colluvial surfaces that spill out onto and grade into alluvial-fan deposits; also present within upland valleys; thickness generally less than 20 feet (6 m).

Qlc Lacustrine and colluvial deposits, undivided (Holocene to upper Pleistocene) – Primarily gravel and sand, but may include lacustrine fine-grained deposits; commonly includes talus in upper parts of deposits; mantles bedrock and fills washes, locally remobilized by slope-wash and rock-fall processes; locally marked by prominent secondary shorelines; mapped on northwest side of Granite Peak; thickness typically 0 to 10 feet (3 m), but locally thicker.

Qea **Eolian and alluvial deposits, undivided** (Holocene) – Mixed eolian and alluvial deposits mapped as stacked units Qea/Qlf and Qed-Qea/Qlf; see descriptions below.

Human-Derived Deposits

Qh Human disturbance (Historical) – Fill and disturbance from human development on more extensive areas including wastewater treatment lagoons, sanitary landfill, and Michael Army Airfield; thickness generally less than about 10 to 20 feet (3–6 m).

Stacked-unit deposits

We map 22 stacked-unit deposits consisting of a discontinuous veneer of the first unit (surficial deposits) overlying the second unit (surficial deposits or bedrock). Several of these units are mapped across the area and primarily include eolian deposits (Qei, Qes, Qed) and lacustrine gravel of Lake Bonneville (Qlg). Although most bedrock in the map area is partly covered by colluvium or other surficial deposits, we use stacked units to indicate those areas where bedrock is mostly obscured by thin or discontinuous surficial deposits that are derived from more than just residual weathering of underlying bedrock.

Qei/unit (Qei/Qal, Qei/Qac, Qei/Qlf)

Eolian silt over unit (Holocene over Holocene through upper Pleistocene) – Windblown silt overlying various surficial-deposit units; Qei/Qlf surface commonly contains distinctive vegetation stripes (characteristic landforms of sheetflow plains in arid to semiarid regions) (see, for example, Klausmeier, 1999; Wakelin-King, 1999; also see Oviatt and others, 2003); thickness of upper unit less than 3 feet (1 m).

Qes/unit (Qes/Qla, Qes/Qafy, Qes/Qlg, Qes/Qlf, Qes/Tlw?, Qes/Psl, Qes/Pofc)

Eolian sheet sand over unit (Holocene over Holocene through Lower Permian) – Windblown sand and some silt in sheets overlying various surficial-deposit and bedrock units; thickness of upper unit probably less than 10 feet (3 m).

Qed/unit (Qed/Qla, Qed/Qlf, Qed/Tac)

Eolian dune sand over unit (Holocene over Holocene through Tertiary) – Windblown sand and some silt in dunes and dune fields overlying various surficial-deposit and bedrock units; thickness of upper unit probably less than 20 feet (6 m).

Qlg/unit (Qlg/Tlw, Qlg/Psl, Qlg/Pobp, Qlg/PPo, Qlg/rx)

Lacustrine gravel (Lake Bonneville) over unit (upper Pleistocene over Tertiary through Cambrian?) – Sandy and pebbly gravel overlying various bedrock units; thickness of upper unit probably less than 20 feet (6 m).

Qal/Qlf Alluvial deposits over lacustrine fine-grained deposits (Holocene over upper Pleistocene) – Sand, silt, clay, and some gravel in alluvial channels and sheets overlying lacustrine silt, clay, marl, and some sand; present between Granite Peak and Old River Bed; thickness of upper unit probably less than 6 feet (2 m).

Qafy/Qlf

Younger alluvial-fan deposits over lacustrine finegrained deposits (Holocene to upper Pleistocene over upper Pleistocene) – Gravel, sand, and fine-grained alluvial-fan deposits overlying lacustrine sand, silt, marl, and clay; present along periphery of Granite Peak and in some upland valleys of eastern Cedar Mountains; thickness of upper unit probably less than 10 feet (3 m). Trd

Trs

Tlw

Tit

Qea/Qlf

Eolian and alluvial deposits over lacustrine fine-grained deposits (Holocene over upper Pleistocene) – Windblown silt in sheet form adjacent to and locally covering alluvial sand and gravel in unmapped channels that collectively overlie lacustrine marl and fine-grained deposits; locally saline or gypsiferous; form extensive mudflats of southern Great Salt Lake Desert; may locally include small areas of thicker eolian deposits; thickness of upper unit probably less than 15 feet (5 m).

Qes-Qea/Qlf

Eolian sand with eolian and alluvial deposits over lacustrine fine-grained deposits (Holocene over upper Pleistocene) — Discontinuous exposures of windblown dune sand and some silt interspersed with windblown silt in sheet form adjacent to and locally covering alluvial sand and gravel in unmapped channels that collectively overlie lacustrine marl and fine-grained deposits; locally saline or gypsiferous; mapped in three areas on mudflats where small dunes are difficult to map individually at this scale; thickness of upper unit probably less than 20 feet (6 m).

TERTIARY ROCK UNITS

Geochemical and age data for Tertiary rocks are presented in Clark (2015), figures 3 and 4, table 3, UGS & NMGRL (2007, 2009a, 2009b), and UGS & NIGL (2012). Rock names are from the total alkali-silica classification diagram of LeBas and others (1986).

Tbx Breccia (Tertiary?) – One northern Dugway Range exposure of heterogeneous jumbled bedrock blocks and fragments in a reddish, clayey, calcareous matrix (possible breccia pipe); blocks are chiefly limestone and siltstone of the Woodman Formation, but in places include fragments of limestone from the Ochre Mountain Limestone and Joana Limestone (Staatz, 1972); age unknown, assumed Tertiary; Staatz (1972) mapped as intrusive breccia; circular exposure is about 500 feet (150 m) in diameter.

Rhyolitic dikes of Granite Peak (Miocene) – Grayish-orange, weathering to dark-yellowish-brown, porphyritic rhyolite with phenocrysts of feldspar and biotite; cross-cuts granite (unit Jg), granodiorite (unit Jgd), and pegmatite dikes; prior K-Ar age of about 13 Ma (Moore and McKee, 1983), new ⁴⁰Ar/³⁹Ar age of 7.78 ± 0.05 Ma on sanidine (UGS & NMGRL, 2007); dikes probably related to rhyolite of Sapphire Mountain; width to 30 feet (10 m).

Rhyolite of Sapphire Mountain (Miocene) – Palered, weathering to dark-yellowish-brown and moderate-red, porphyritic rhyolite lava flow; contains about 10% phenocrysts of quartz, sanidine, and minor biotite in an aphanitic groundmass; locally includes flow breccia; forms cliffy exposures on Sapphire Mountain; 40 Ar/ 39 Ar age of 8.20 ± 0.05 Ma on sanidine (UGS & NMGRL, 2007); exposed thickness is 450 feet (140 m).

Latitic rocks of Wildcat Mountain (Eocene?) – Dark- to moderate-gray and pale-red latite lava flows and dark-gray trachydacite intrusions associated with local vents; exposed on west side of Wildcat Mountain; rocks are porphyritic to aphanitic and locally vesicular; blocky exposures commonly draped with lacustrine gravel and eolian sand; no age data obtained; previously mapped as Tertiary basalt and basaltic andesite (?) (Moore and Sorensen, 1979); mostly mapped as stacked units Qlg/Tlw and Qes/Tlw?, and queried in exposures that were not directly inspected; exposed thickness up to 120 feet (40 m).

Tdd Dacitic dikes of Granite Peak (Eocene?) – Medium-gray to medium-dark-gray porphyritic dacite dikes on northwest side of mountain; only one such dike is mapped; uncommon, unmapped latite dikes are also present; cross-cuts granite (unit Jg), granodiorite (unit Jgd), and pegmatite dikes; no age data; width to 30 feet (10 m).

Trachytic intrusions of northern Dugway Range (Eocene?) – Gray to reddish-brown aphanitic to porphyritic trachyte and tephriphonolite (previously called rhyodacite by Staatz, 1972); locally with phenocrysts of quartz, plagioclase, biotite, and amphibole; locally vesicular, highly oxidized and devitrified; occurs as plugs along Buckhorn fault; also includes small areas of flow breccia and associated tuffs (see Staatz and Carr, 1964; Staatz, 1972; Kelley and others, 1987; Kelley and Yambrick, 1988; Klatt, 2006); age estimate of 36? Ma (Lindsey, 1979), UGS obtained unreliable radiometric age (Lisa Peters, NMGRL, written communication, 2008); exposures to 1400 feet (430 m) across.

Tso

Trr Rhyolite of Rydalch Canyon area (Eocene) – Light-gray and very pale orange rhyolitic ash-flow tuff and intrusion exposed south and east of Rydalch Canyon in southern Cedar Mountains; contains about 25% phenocrysts of feldspar, quartz, hornblende, and biotite; Ken Krahulec (UGS, verbal communication, 2013) reported that the central part of the outcrop area (at sample Trr2) may be a stock; forms slopes, rounded knobs, and cliffs; ⁴⁰Ar/³⁹Ar age of 39.18 ± 0.06 Ma (sanidine) (UGS & NIGL, 2012); exposed thickness to 650 feet (200 m).

Tid Dacitic intrusions of White Rock and Little Granite Mountain (Eocene) – Light-gray, weathering to white and yellowish-gray, porphyritic dacite with phenocrysts (~25%) of plagioclase, quartz, biotite, and amphibole (0.5–2 mm long average); groundmass is intergrowth of plagioclase, potassium feldspar, and quartz (Maurer, 1970; Moore and Sorensen, 1977); forms isolated, rounded, steep-walled exposures; ⁴⁰Ar/³⁹Ar ages of 38.69 ± 0.10 Ma (sanidine) for White Rock and 39.56 ± 0.10 Ma (biotite) and 40.95 ± 0.32 Ma (hornblende) for Little Granite Mountain (UGS & NMGRL, 2009a, 2009b); exposures to 9500 feet (2900 m) across.

Tac Andesitic and dacitic rocks of southern Cedar Mountains (Eocene) – Dark- to light-gray and palered lava flows interlayered with lahars and less common tuffs; lava flows are porphyritic to aphanitic, and phenocrysts include feldspar, quartz, and biotite; lahars contain clasts of intermediate volcanic rocks up to 4 feet (1 m) across; variously welded ash-flow tuffs contain phenocrysts of feldspar, hornblende, and biotite: calc-alkaline affinities are similar to those of Oligocene-Eocene rocks in the region (Clark, 2015); forms slopes to cliffs; erupted from local vents mapped as unit Tiac, described below; 40 Ar/39 Ar ages of 38.17 ± 0.47 and 40.66 ± 0.45 (groundmass) and 41.73 ± 0.24 Ma (hornblende) (UGS & NMGRL, 2009b); exposed thickness to 1200 feet (370 m).

Tiac Andesitic intrusions of southern Cedar Mountains (Devils Postpile, Six Horse Pass, Tabbys Peak) (Eocene) – Dark-gray porphyritic to aphanitic andesitic intrusions associated with local vents for extrusive calc-alkaline volcanic rocks (unit Tac); locally contains phenocrysts of feldspar, hornblende, and lesser biotite; columnar jointing of exposures common—subvertical for Devils Postpile and Tabbys Peak, and horizontal for Six Horse Pass; Devils Postpile was previously called Moronis Postpile (Maurer, 1970); ⁴⁰Ar/³⁹Ar ages of 39.55 ± 0.22 Ma (groundmass) from Devils Postpile and 40.61 ± 0.78 Ma (groundmass) from Tabbys Peak (UGS & NMGRL, 2009b); exposures to 1600 feet (490 m) across.

Older Tertiary strata (Eocene) – One area southwest of Dugway (English Village) of grayish-orange, very pale orange, and moderate-orange-pink lacustrine limestone that is locally oncolitic, moderately crystalline, and indistinctly to thin bedded; underlain by small exposure of moderate-reddish-orange tuffaceous sandstone; poorly exposed on flank of gravel-covered area; U-Pb detrital zircon age of similar strata to east at Davis Knolls and Vernon Hills is 46.77 ± 1.28 Ma and 38.70 + 0.28/– 0.62 Ma (UGS & AtoZ, 2013; Clark and others, 2012, in review); exposed thickness is 12 feet (4 m).

JURASSIC TO NEOPROTEROZOIC? ROCK UNITS OF GRANITE PEAK

Granite Peak (elevation 7082 feet [2159 m]) is the highest point of an unnamed mountain of largely granitic rock on Dugway Proving Ground. This mountain is informally known as Granite Mountain and Granite Peak Mountain. Refer to the geologic map by Clark and others (2009). Geochemical and age data for Jurassic rocks are presented in Clark (2015), figure 5, tables 3 and 4, Christiansen and Vervoort (2009), and UGS & NMGRL (2007, 2009a). Rock names are from the total alkali-silica classification diagram of Middlemost (1994).

Jgu Foliated granodiorite and granite of Granite Peak, undivided (Late Jurassic) – Foliated granodiorite (unit Jgd) with sills and dikes of granite (unit Jg) exposed in the central and western part of mountain; exposed thickness is 400 feet (120 m).

Jgd Foliated granodiorite of Granite Peak (Late Jurassic) – Medium-light-gray to medium-gray granodiorite with variable chemical composition (decreasing silica) to quartz monzonite, monzonite, diorite, and monzodiorite; primary minerals include plagioclase > quartz > alkali-feldspar > biotite > amphibole > muscovite (Fowkes, 1964; Christiansen and others, 2007b; Jensen and others, 2007); rock is weakly to strongly foliated, contains uncommon dark xenoliths and local large feldspar crystals; cut by numerous unmapped, white, beryl-bearing pegmatite dikes in various forms (Fowkes, 1964; Clark and others, 2009) as much as 100 feet (30 m) thick; also cut by minor aplite dikes, quartz veins, and younger dikes (units Trd, Tdd); granodiorite is believed to be altered upper part of granite intrusion (unit Jg) (Clark and Christiansen, 2006; Christiansen and others, 2007b; Jensen and others, 2007); forms rounded to rugged exposures; some fault and fracture zones in granodiorite and associated granite (unit Jg) are mineralized with hematite and lesser amounts of base metal-bearing minerals; Jensen and others (2007) and Clark and others (2009) provided isotopic data on granodiorite; U-Pb zircon age determination of 149.8 \pm 1.3 Ma (intrusion age; table 4) (Clark and Christiansen, 2006; Christiansen and others, 2007b; Jensen and others, 2007; Christiansen and Vervoort, 2009); 40 Ar/ 39 Ar ages of 15.97 \pm 0.04 Ma on biotite and 27.13 \pm 0.05 Ma on K-feldspar (cooling and possibly unroofing ages; table 3) (Clark and others, 2009; UGS & NMGRL, 2009a); exposed thickness is about 2000 feet (600 m).

Jg Granite of Granite Peak (Late Jurassic) - White (leucocratic) granite that weathers to pale-orange and moderate-yellowish-brown; primary minerals include quartz > plagioclase > alkali-feldspar > muscovite > biotite (Fowkes, 1964; Christiansen and others, 2007b; Jensen and others, 2007); locally includes dark schistose inclusions and large potassium feldspar crystals; generally weakly foliated, except in northeastern exposures where strong flow foliation exists in upper part near contact with foliated granodiorite; cut by a few pegmatite and aplite dikes, quartz veins, and younger dikes (units Trd, Tdd); forms rounded to rugged exposures; Jensen and others (2007) and Clark and others (2009) provided isotopic data on granite; U-Pb zircon age determination of 148.8 ± 1.3 Ma (intrusion age; table 4) (Clark and Christiansen, 2006; Christiansen and others, 2007b; Jensen and others, 2007; Christiansen and Vervoort, 2009); 40 Ar/ 39 Ar ages of 13.69 \pm 0.12 Ma on muscovite and 19.14 ± 0.08 Ma on K-feldspar (cooling and possibly unroofing ages; table 3) (Clark and others, 2009; UGS & NMGRL, 2009a); exposed thickness is 1400 feet (425 m).

PzZm Metasedimentary rocks of Granite Peak (Paleozoic? or Neoproterozoic?) – Metasedimentary rocks composed of schist with minor quartzite, and marble with lesser schist intruded by granodiorite (unit Jgd) and leucogranite (unit Jg) sills and dikes at the south end of the mountain; approximately 60% metasedimentary rocks and 40% intrusions; forms ledges to cliffs; metasedimentary rocks may correspond to part of the Paleozoic section, to part of the Neoproterozoic McCoy Creek Group or Trout Creek Sequence of the southern Deep Creek Range (see Rodgers, 1989), or, less likely, to Neoproterozoic units of the Sheeprock Mountains (Christie-Blick, 1982); locally cut by pegmatite and aplite dikes and quartz veins; in fault contact with granodiorite (unit Jgd); exposed thickness is 2300 feet (700 m).

PERMIAN TO MISSISSIPPIAN ROCK UNITS OF SOUTHERN CEDAR MOUNTAINS, WILD-CAT MOUNTAIN, LITTLE DAVIS MOUNTAIN

Psl Sandstone, limestone, and dolomite (Lower Permian, Leonardian) – Light-brown to pale-red sand-

stone that weathers to dark brown, interbedded with moderate-gray cherty limestone and dolomite that weathers to light gray, and some calcareous sandstone in lower part; bedding is thin to thick to indistinct, forming ledgy and cliffy outcrops; sandstone is slightly calcareous with fine to medium sand and tabular cross-bedding; limestone and lesser dolomite are finely crystalline and locally bioclastic, with black chert in nodules and thin beds; contains Parafusulina (fusulinid) fossils near base indicating a Leonardian age (table 5); Maurer (1970) mapped as Permian unnamed formation; similar stratigraphic interval is present to the north in the Grassy and Hogup Mountains (Doelling, 1964; Miller and others, in preparation); top not exposed, and incomplete thickness is 2000 feet (600 m) at southern Cedar Mountains; Maurer (1970) reported a measurement of 3953 feet (1205 m) north of map area where this unit underlies Grandeur Member of the Park City Formation.

PPo Oquirrh Group, undivided (Lower Permian, Leonardian? to Lower Pennsylvanian, Morrowan?)

- Mapped as undivided unit in Wildcat Mountain because the stratigraphic and structural relationships to Oquirrh strata in the southern Cedar Mountains is unclear; only reconnaissance mapping was conducted there due to access restrictions, exposed (incomplete) thickness is about 1500 feet (460 m).

Oquirrh Group of the southern Cedar Mountains herein includes Lower Permian and Pennsylvanian formations of the Bingham Sequence after Laes and others (1997) (see figure 2), also see Clark and others (2012) and Constenius and others (2011):

PIPofm Oquirrh Group, Freeman Peak-Curry Peak and Bingham Mine Formations, undivided (Lower Permian, Wolfcampian, and Upper Pennsylvanian, Virgilian) – Combined unit in two areas of Cedar Mountains: (1) along Cedar thrust, north of Rydalch Canyon, and (2) small exposure on southwest margin, south of Orme and Bitter Springs.

Pofc Oquirrh Group, Freeman Peak and Curry Peak Formations, undivided (Lower Permian, Wolfcampian) – Medium- to dark-gray, weathering to yellowish-gray, calcareous, fine-grained sandstone and siltstone with uncommon very pale orange, mediumgray and pale-red orthoquartzite and sandy limestone; laminated to thick-bedded unit breaks into chips and plates forming rounded hills and slopes with occasional ledges; "worm trail" markings common on bedding planes in lower part of unit; also contains *Schwagerina* and *Triticites* cf. *T. meeki* (fusulinids) that indicate a middle to early Wolfcampian age (table 5); contact of Curry Peak and underlying Bingham Mine Formation is an unconformity to the

east (Welsh and James, 1961) but no obvious break here; corresponds to most of Maurer's (1970) Unit 4 and Unit 5 (figure 2); 3500 feet (1065 m) thick at southern Cedar Mountains.

Oquirrh Group, Bingham Mine Formation (Upper Pennsylvanian, Virgilian-Missourian) – Very pale orange to pale-red calcareous sandstone with lesser medium-gray sandy limestone; thin- to medium-bedded, forming ledges and slopes; fossils include brachiopods, bryozoans, and fusulinids (Triticites, Pseudofusulinella); fusulinids indicate a Virgilian to Missourian age (table 5); corresponds to upper part of Maurer's (1970) Unit 3 and lower part of Unit 4 (figure 2); 2700 feet (825 m) thick at southern Cedar Mountains.

Pobw Oquirrh Group, Butterfield Peaks Formation and West Canyon Limestone, undivided (Middle to Lower Pennsylvanian, Desmoinesian-Morrowan) – Combined unit mapped in small exposures of southern Cedar Mountains.

Pobp Oquirrh Group, Butterfield Peaks Formation (Middle to Lower Pennsylvanian, Desmoinesian-Morrowan) – Medium- to dark-gray, sandy limestone, cherty limestone, and fossiliferous limestone interbedded with light-brown calcareous sandstone and quartzite; thin- to very thick bedded, forming ledges, cliffs, and slopes of a cyclic character; lower part forms ledgy escarpment; limestone is finely crystalline to bioclastic; gray, yellow-brown, and black chert occurs as spherical nodules and semi-bedded masses; contains sandy laminae and horizontally flattened concretionary structures; overall clastic percentages increase upsection; fossils include Chaetetes and Syringopora (colonial corals), rugose corals, fusulinids (Fusulina, Fusulinella, Beedeina, Millerella), brachiopods, and bryozoans; fusulinids indicate a Desmoinesian to Atokan age (our table 5; Maurer, 1970); corresponds to Maurer's (1970) Unit 2 and most of Unit 3 (figure 2); queried in small exposure between Wig Mountain and Cedar thrust faults; 4150 feet (1265m) thick at southern Cedar Mountains.

Powc **Oquirrh Group, West Canyon Limestone** (Lower Pennsylvanian, Morrowan to Upper Mississippian?) Medium- to dark-blue-gray and brown-gray limestone and fossiliferous limestone with sparse chert; weathers to gray and yellow-brown; thin- to mediumbedded, forming ledges and slopes; formation is limestone interval at base of Oquirrh Group; conodont sample has large age range (table 5); corresponds to Maurer's (1970) Unit 1 (figure 2); 500 to 800 feet (150-245 m) thick at southern Cedar Mountains.

Mmc Manning Canvon Formation (Lower Pennsylvanian? to Upper Mississippian) – Gray to black, fissile, slope-forming shale with lesser light-brown and multicolored quartzite and uncommon brownishgray, carbonaceous limestone; typically forms dark shaley slopes littered with quartzite fragments; crops out in southern Cedar Mountains and near Little Davis Mountain; interval of regional decollement; probably 1500 to 2000 feet (450-600 m) thick in southern Cedar Mountains (Maurer, 1970), but base not exposed, and small exposures near Little Davis Mountain are both not in contact and are in fault contact with the Great Blue Limestone.

Mgb Great Blue Limestone (Upper Mississippian) - Medium- to dark-gray, typically medium- and thickbedded, finely crystalline limestone and fossiliferous limestone that forms rugged ledges; black and gray chert locally common as nodules or beds; no obvious shaley intervals; fossils include colonial and rugose corals, crinoids, and bryozoan fragments; southwestern exposures at Little Davis Mountain are silicified; incomplete thicknesses of 2440 feet (745 m) at southern Cedar Mountains (Maurer, 1970) and 1200 feet (370 m) at Little Davis Mountain.

Mh Humbug Formation (Upper Mississippian) – Yellowbrown and gray sandstone and quartzite, and mediumto dark-gray limestone mostly in middle part; forms slopes and ledges; sandstone weathers to brown and maroon, is fine to medium grained, thin to medium bedded; limestone is thin to medium bedded with numerous thin horizontal black chert stringers, and locally common corals and brachiopods; crops out in one area near Wide Hollow along Cochran Spring thrust, southern Cedar Mountains; base not exposed, incomplete thickness is 1014 feet (310 m) (Maurer, 1970).

MISSISSIPPIAN TO CAMBRIAN ROCK UNITS OF NORTHERN DUGWAY RANGE, WIG MOUNTAIN, CAMELS BACK RIDGE, SIMPSON BUTTES

Мо Ochre Mountain Limestone (Upper Mississippian) - At northern Dugway Range, medium-gray limestone and a few interbeds of dark-gray dolomite; thin to thick bedded and locally cherty; horn corals locally common; forms ledgy exposures (Staatz, 1972); at Wig Mountain, medium- to dark-gray limestone and fossiliferous limestone with uncommon black nodular chert; medium- to thick-bedded, forming rugged ledges and cliffs; isolated exposure north of Wig Mountain contains brachiopods and numerous large crinoid columnals; incomplete thicknesses of 700 feet (200 m) at northern Dugway Range (Staatz, 1972), and 600 feet (180 m) at Wig Mountain.

Mw Woodman Formation (Upper to Lower Mississippian) - At northern Dugway Range, upper part thin-

bedded, light-gray silty limestone with a 20-foot-thick (6 m), brown-weathering quartzite near base, and lower part of thin-bedded, reddish-brown, calcareous siltstone; forms slopes with some ledges (Staatz, 1972); *Wig Mountain* exposures of very pale orange calcareous sandstone and siltstone, medium-gray cherty limestone, fossiliferous limestone, and sandy limestone; black chert in nodules and beds; very thin to thin bedded; complete thicknesses of 785 feet (240 m) at northern Dugway Range (Staatz, 1972) and 1000 feet (300 m) at Wig Mountain.

Dss

- Mj Joana Limestone (Lower Mississippian) Moderategray limestone and fossiliferous limestone that is fine grained, locally with some chert; thin to very thick bedded and forms ledges; Staatz (1972) mapped as Madison Limestone equivalent in northern Dugway Range; unconformably overlies Guilmette Formation; complete thicknesses of 315 feet (95 m) at northern Dugway Range (Staatz, 1972) and 300 feet (90 m) in limited exposures at Wig Mountain.
- Ded Devonian-Cambrian dolomite (Upper Devonian? to Middle Cambrian?) Two isolated exposures where formation determination is unclear; includes small exposure on mud flat between the Old River Bed and northern Dugway Range of moderate-gray to moderate-brown dolomite that weathers to light brown, dark brown and pale red with common near-vertical fractures; exposed thickness 25 feet (8 m); queried in single outcrop on Goodyear Road near western DPG border (Baker Strong Point or Black Point area) that was not accessible; exposed thickness roughly 50 feet (15 m).
- Dg Guilmette Formation (Upper to Middle Devonian) - At northern Dugway Range, exposures of lightto dark-gray, commonly sandy-textured dolomite; upper part contains interbedded light-gray limestone and brown-weathering gray to white dolomitic quartzite, middle part is thick to very thick bedded and contains some medium-bedded gray limestone, and lower part contains interbedded brown-weathering dolomitic and calcareous quartzite; Amphipora (stromatoporoid) fossils common in some dolomite beds of middle part; forms cliffy and ledgy outcrops; Staatz (1972) mapped as Hanauer Formation, Gilson Dolomite, and Goshoot Formation (local names not used on this map); at Wig Mountain, moderate-gray to moderate-brown, thick- to very thick bedded dolomite; local laminated surface appearance; includes ~40-foot-thick (~12 m), dark-reddish-brown quartzite at top of formation; queried at Camels Back Ridge in faulted section where is moderate- to dark-gray, finely to moderately crystalline dolomite that locally weathers brownish gray and is thin to thick bedded and forms ledges; Devonian strata were apparently

depositionally thinned near the Stansbury uplift (Rigby, 1959); incomplete thicknesses of 2180 feet (660 m) at northern Dugway Range (Staatz, 1972) and about 500 feet (150 m) at Camels Back Ridge, and complete thickness is 400 to 800 feet (120–250 m) at Wig Mountain.

Simonson Dolomite and Sevy Dolomite, undivided (Middle to Lower Devonian) – Combined unit at Wig Mountain; moderate gray, thin- to medium-bedded dolomite; weathers to very light and light gray with laminated surface appearance; lighter colored, more distinctly bedded, and less resistant than adjacent formations; unconformable with underlying Laketown; thickness is 100 feet (30 m) at Wig Mountain.

Dsi Simonson Dolomite (Middle Devonian) – At northern Dugway Range, gray to black dolomite that is very thick bedded, crystalline, and sandy-textured; forms less resistant ledges than overlying Guilmette Formation; Staatz (1972) mapped as Engelmann Formation (local name not used on this map); at Camels Back Ridge, light- to dark-gray, finely to moderately crystalline dolomite that locally weathers brownish gray; local zones of chert; thin to very thick bedded, forming cliffs and ledges; incomplete thicknesses of 1080 feet (330 m) at northern Dugway Range (Staatz, 1972) and about 500 feet (150 m) at Camels Back Ridge.

Dsy Sevy Dolomite (Lower Devonian) – Moderate-gray, finely crystalline dolomite that weathers to light gray with a laminated surface appearance; thin to medium bedded in ledges and slopes; unconformity between Sevy and underlying Laketown; thickness is about 250 feet (75 m) at Camels Back Ridge.

SI Laketown Dolomite (Silurian) – At Wig Mountain, light- to dark-gray, weathers to light- and moderatebrown, very thick bedded dolomite commonly with small open vugs, local black chert, laminated appearance, and case hardening; thinner bedded interval (roughly 50 feet [15 m] thick) with dark-brown and light-gray dolomite is about 500 feet (150 m) above base; formation generally cliffy and indistinctly bedded; at Camels Back Ridge, moderate- to darkgray, finely to moderately crystalline dolomite that locally weathers to light and moderate brown and light gray, and that contains some intervals of light gray dolomite; contains gray and red chert in beds, masses and nodules, and rust-colored case hardening; mostly very thick bedded, forming cliffs and ledges; to south, Hintze (1980) separated into several members corresponding to formations of Staatz and Carr (1964); complete thickness is 1800 feet (550 m) at Wig Mountain and incomplete thickness is about 500 feet (150 m) at Camels Back Ridge.

€ou

Oes Ely Springs Dolomite (Upper Ordovician) – At Wig Mountain, moderate-gray, thin- to medium-bedded dolomite that weathers to moderate brown and light gray; forms more distinct and less resistant beds between enclosing formations; at *Camels Back Ridge*, includes upper part (Floride Member of Hintze, 1980) and lower part (lower member) not mapped separately; upper part is very light gray, finely crystalline dolomite with indistinct to medium bedding; lower part is cherty, resistant, moderate-gray dolomite at top underlain by brown-weathering, less resistant, thin-bedded dolomite; both parts are thin to thick bedded, forming ledges, cliffs, and slopes; unconformity with underlying units associated with the Tooele arch (Hintze, 1959) where Eureka Quartzite and Pogonip Group are not present; complete thicknesses of 300 feet (90 m) at Wig Mountain and 250 feet (75 m) at Camels Back Ridge.

- Ocu Lower Ordovician and Upper-Middle Cambrian strata, undivided (Lower Ordovician? to Upper-Middle Cambrian?) Combined unit in Simpson Buttes due to lack of access; gray-, brown-, and pink-weathering, thin- to very thick bedded dolomite and limestone; may correspond to parts of Pogonip Group, Notch Peak Formation, Orr Formation, Lamb Dolomite, and Trippe Limestone; exposed thickness about 2300 feet (700 m) at Simpson Buttes.
- Op Pogonip Group, undivided (Middle-Lower Ordovician to Upper Cambrian?) Upper part of dark-gray and moderate-gray, finely to moderately crystalline dolomite, underlying moderate-gray intraformational conglomerate with siltstone and limestone; thin to medium bedded, forming ledges and slopes; exposed in low hills west of Camels Back Ridge; may include part of Kanosh Shale? and underlying formations are described by Hintze (1980); incomplete thickness up to 150 feet (45 m) at Camels Back Ridge.
- €n Notch Peak Formation (Lower Ordovician? to Upper Cambrian) – At Wig Mountain, exposures are moderate-gray dolomite that weathers to light and moderate brown and gray brown, locally with a mottled appearance; locally sandy, with dark brown laminae, and calcite rods; thin to very thick bedded; at Camels Back Ridge, moderate to dark-gray, finely to moderately crystalline dolomite, with some intervals that are light gray, tan, and light pink (some up to several feet/meters thick); medium to very thick bedded, cliff and ledge forming; locally includes pisolites, calcite rods, and Girvanella (algae); corresponds to Dugway Ridge Formation of Staatz and Carr (1964); incomplete thicknesses of 1000 feet (300 m) at Wig Mountain and about 500 feet (150 m) at Camels Back Ridge.

Orr Formation, upper part (Upper Cambrian) – Very light gray to light-gray, finely to moderately crystalline dolomite and limestone, and green and light-brown shale; commonly medium to thick bedded; forms less resistant and lighter colored interval between Notch Peak Formation and Big Horse Limestone that likely includes (in descending order) Sneakover Limestone Member, Corset Spring Shale Member, Johns Wash Limestone Member, and Candland Shale Member; corresponds to Fera Limestone of Staatz and Carr (1964); 200 feet (60 m) thick at Camels Back Ridge.

Cob Orr Formation, Big Horse Limestone Member (Upper Cambrian) – Moderate-gray to tan-gray, finely to moderately crystalline limestone with some intervals weathering to light tan, pink, and mottled; medium to very thick bedded, resistant interval forming cliffs and ledges; locally dolomitized; corresponds to Straight Canyon Formation of Staatz and Carr (1964); 425 feet (130 m) thick at Camels Back Ridge.

- Lamb Dolomite (Upper? to Middle Cambrian) Upper part is less resistant, mostly very thin to thin bedded and commonly rusty and pink weathering, and consists of ledges of moderate-gray oolitic and silty limestone and flat-pebble conglomerate, underlain by moderate-gray dolomite and limestone with rusty-colored blebs and layers; lower part of more resistant gray dolomite that locally weathers to mottled gray, pink gray, and light brown, is moderately to coarsely crystalline, contains intervals of *Girvanella* (algae), and forms a thin- to very thick bedded ledgy interval; 900 feet (275 m) thick at Camels Back Ridge.
- Trippe Limestone (Middle Cambrian) –Upper part is moderate-gray, laminated and nodular limestone, shale, intraformational conglomerate, and light-tan-weathering dolomite that is laminated to medium bedded; lower part is light- to moderate-gray, locally mottled, laminated to very thick bedded limestone; unit forms generally less resistant and ledgy interval between Lamb Dolomite and Pierson Cove Formation; corresponds to upper part of Fandangle Limestone of Staatz and Carr (1964); 700 feet (215 m) thick at Camels Back Ridge.
- Pierson Cove Formation (Middle Cambrian) Moderate-gray limestone and silty limestone with some light-gray dolomite interbeds; thin to very thick bedded forming ledges to cliffs; unit locally dolomitized; corresponds to lower part of Fandangle Limestone of Staatz and Carr (1964); incomplete thickness about 800 feet (245 m) at Camels Back Ridge.
- **Cpm Prospect Mountain Quartzite** (Lower Cambrian) White to tan, resistant, thick-bedded quartzite with local thin beds of olive-green, micaceous shale and lenses of quartz-pebble conglomerate (Staatz, 1972);

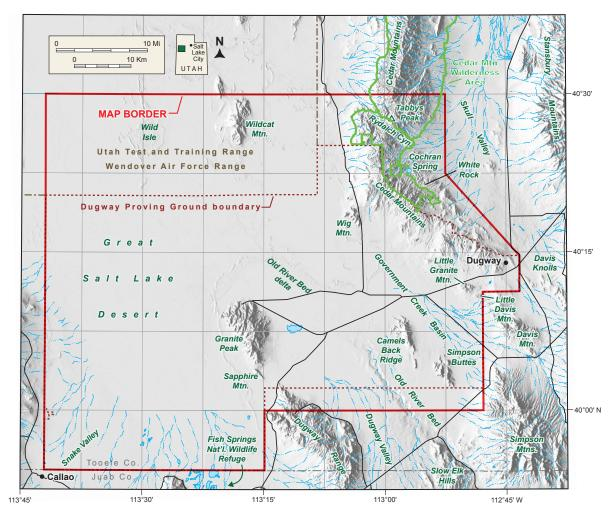


Figure 1. Primary geographic features associated with Dugway Proving Ground and adjacent areas.

		Maure	er (1970)				This Map			
str gra	me- rati- phic nit	Cochran Spring section Feet (Meters)	Overall Feet (Meters)	Feet Formation		Cochran Spring section Feet (Meters)	Overall Feet (Meters)	Sample Numbers	Tim stra grap un	ati- ohic
PERMIAN	Wolf- campian	340+ (104+)	1935+ - 2750 (590+ - 838)	Unit 5	Freeman Peak and Curry Peak	2713	3500 (1065)	— D-60	Wolfcampian	PERMIAN
	Virgilian	2762 (842)	2762 - 3000 (842 - 915)	Unit 4	Formations	(827)		— D-75 D-69		
ZIAN	1 '				Bingham Mine Formation	1000 (305) fault	2700 (825)	— D-76 D-68 — D-52 D-57 — D-71	Misso. -Virgil.	5
PENNSYLVANIAN	n - Desmoines	2556 (779)	2556 - 3000+ (779 - 915+)	Unit 3	Butterfield Peaks	fault 2660 (811)	4150 (1265)	— D-70	Atokan- Desmoinesian	PENNSYLVANIAN
	Morrowan - Atokan	715 (218)	715 - 1400 (218 - 427)	Unit 2	Formation					PENNS
MISS.	≥ ?-: Chest.	434 (132)	434 (132)	Unit 1	West Canyon Limestone	500 (150)	500-800 (150-245)	— D-50	Morro- wan	
	Total nickne		8402+ - 10,584+ (2562+ - 3229+)		-	6873 (2095)	11,000 (3355)			

Figure 2. Comparison of Oquirrh strata nomenclature and map units of the southern Cedar Mountains. Maurer (1970) provided thicknesses for his units measured in the Cochran Spring section and overall estimates. Our work indicated the Cochran Spring section is incomplete and provide revised thickness estimates. The stratigraphy used in this map for the Lower Permian (Wolfcampian) and Pennsylvanian formations is based on that of the Oquirrh Mountains/Bingham mining district (see Laes and others, 1997).

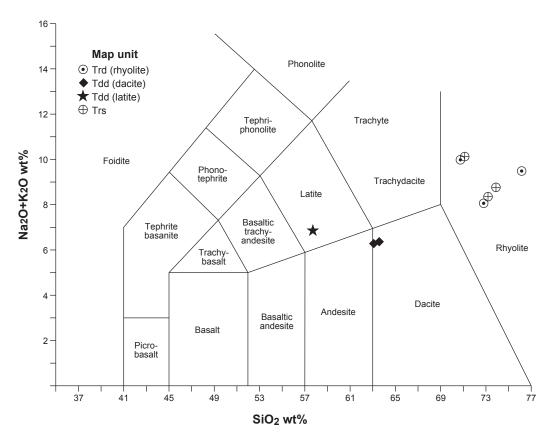


Figure 3. Total alkali-silica classification plot (after LeBas and others, 1986) for Tertiary dikes and volcanic rocks of the Granite Peak and Sapphire Mountain area.

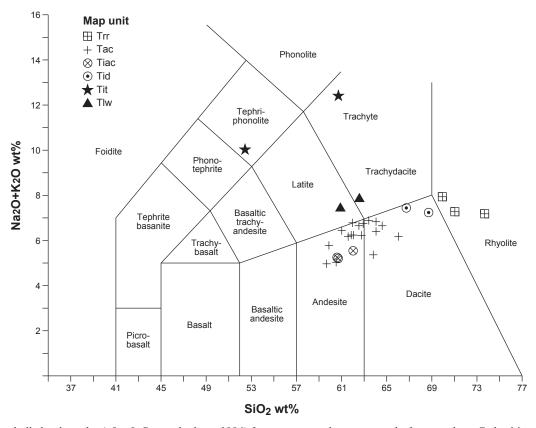


Figure 4. Total alkali-silica plot (after LeBas and others, 1986) for extrusive and intrusive rocks from southern Cedar Mountains and northern Dugway Range.

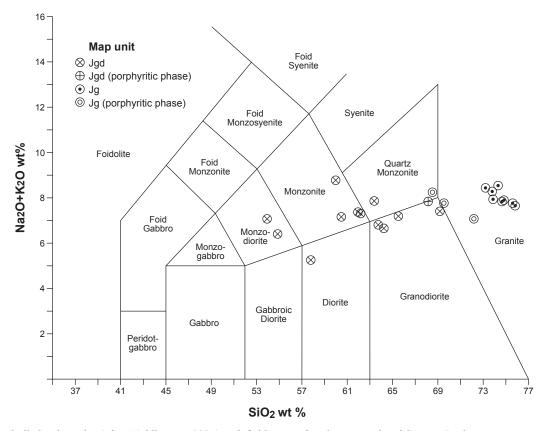


Figure 5. Total alkali-silica plot (after Middlemost, 1994) with field names for plutonic rocks of Granite Peak.

Table 1. Ages and elevations of major shorelines of Lake Bonneville in Dugway Proving Ground and adjacent areas.

Lake Cycle and Phase	Shoreline (map symbol)	Age (Rounded		
Lake Cycle and Phase	Shoreline (map symbol)	radiocarbon years B.P.	calibrated years B.P.1	Elevation feet (meters)
Lake Bonneville				
Transgressive Phase	Stansbury (S)	21 ²	25	4450-4480 (1357-1366)
	Bonneville (B)	15	18	5220-5262 (1591-1604)
	flood			
Regressive Phase	Provo (P)	15-12.5 ^{3, 4, 5}	18-15	4860-4880 (1482-1488)

¹ Calendar calibration using OxCal ¹⁴C calibration and analysis software (v. 4.2) (Bronk Ramsey, 2009) using the INTCAL13 calibration curve (Reimer and others, 2013).

² Oviatt and others (1990). Stansbury high and low.

 $^{^{\}rm 3}$ Miller and others (2013).

⁴ Godsey and others (2011).

⁵ Oviatt (2015).

 Table 2. Radiocarbon ages from Dugway Proving Ground and adjacent areas.

		i											
Field ID	Lab ID	Material dated	UTM E*	UTM N*	Zone	Altitude**	14C age (years)	14C Error	Cal min***	Cal mean	Cal max***	7.5' Quadrangle	Reference
WCM-L53-01	Beta-267663	Organic sediment	299765	4483650	12	1295-1318	8300	50	9133	9287	9440	Wildcat Mountain	Madsen and others (2015)
WCM-L54-01	Beta-206215	Organic sediment	300138	4479844	12	1295-1318	8590	80	9436	9646	9856	Wildcat Mountain	Madsen and others (2015)
WCM-L53-03	Beta-267665	Organic sediment	299765	4483650	12	1295-1318	8740	50	9556	9729	9901	Wildcat Mountain	Madsen and others (2015)
DPGNE-T21	Beta-282098	Plant material	319384	4448189	12	1295-1318	8790	40	9627	9874	10120	Dugway Proving Ground NW	Madsen and others (2015)
DPGNW-14 DPGSE-3A	Beta-131594 Beta-131592	Plant material Plant material	316823 324603	4452807 4442724	12 12	1295-1318 1295-1318	8800 8850	40 40	9665 9745	9900 9952	10134 10158	Dugway Proving Ground NW Dugway Proving Ground SE	Oviatt and others (2003); Madsen and others (2015) Oviatt and others (2003); Madsen and others (2015)
WCMNW-L10-01	Beta-131392 Beta-234836	Organic sediment	290324	4480874	12	1295-1318	8880	60	9744	9967	10190	Wildcat Mountain NW	Madsen and others (2015)
WCM-L54-06	Beta-236937	Shell (Lymnaeidae)	300138	4479844	12	1295-1318	8890	50	9785	9988	10190	Wildcat Mountain	Madsen and others (2015)
WCMNW-L2-01	Beta-179084	Organic sediment	287692	4485305	12	1295-1318	8890	60	9767	9982	10196	Wildcat Mountain NW	Madsen and others (2015)
WCM-L54-03	Beta-234838	Organic sediment	300138	4479844	12	1295-1318	8910	50	9795	9999	10203	Wildcat Mountain	Madsen and others (2015)
WCM-L54-09	Beta-237011	Shell (Physa)	300138	4479844	12	1295-1318	8940	40	9916	10060	10204	Wildcat Mountain	Madsen and others (2015)
WCM-L54-04	Beta-234839	Organic sediment	300138	4479844	12	1295-1318	8980	50	9919	10078	10237	Wildcat Mountain	Madsen and others (2015)
DPGSE-2E GPNE-10	Beta-137105 Beta-221778	Plant material	328059 298712	4437155 4449251	12 12	1295-1318 1295-1318	8990 9010	110 40	9707 9948	10053 10048	10399 10147	Dugway Proving Ground SE Granite Peak NE	Oviatt and others (2003); Madsen and others (2015) Madsen and others (2015)
DPGNW-T9	Beta-282097	Plant material	316747	4444762	12	1295-1318	9080	50	10176	10280	10383	Dugway Proving Ground NW	Madsen and others (2015)
WCM-L54-02	Beta-234837	Organic sediment	300138	4479844	12	1295-1318	9090	60	10170	10323	10476	Wildcat Mountain	Madsen and others (2015)
DPGNW-5H	Beta-124300	Plant material	312665	4456464	12	1295-1318	9170	80	10204	10377	10549	Dugway Proving Ground NW	Oviatt and others (2003); Madsen and others (2015)
GPNE-3	Beta-250000	Plant material	299004	4457321	12	1295-1318	9200	60	10238	10376	10514	Granite Peak NE	Madsen and others (2015)
WCM-L54-05	Beta-234840	Organic sediment	300138	4479844	12	1295-1318	9210	60	10240	10392	10543	Wildcat Mountain	Madsen and others (2015)
GPNE-11 WCMNW-L51-01	Beta-250001 Beta-267658	Plant material	300509 299658	4454589 4476470	12 12	1295-1318 1295-1318	9250 9260	50	10257 10275	10413	10569 10569	Granite Peak NE Wildcat Mountain NW	Madsen and others (2015) Madsen and others (2015)
DPGSE-3C	Beta-135253	Organic sediment Shell (Anodonta)	324603	4442724	12	1295-1318	9330	50	10275	10422	10694	Dugway Proving Ground SE	Oviatt and others (2003); Madsen and others (2015)
GPNE-6	Beta-234320	Plant material	301998	4454537	12	1295-1318	9330	90	10256	10501	10745	Granite Peak NE	Madsen and others (2015)
DPGNW-5I	Beta-124301	Plant material	312665	4456464	12	1295-1318	9350	100	10249	10657	11064	Dugway Proving Ground NW	Oviatt and others (2003); Madsen and others (2015)
DPGSE-1G	Beta-119850	Plant material	326196	4441641	12	1295-1318	9420	120	10297	10700	11103	Dugway Proving Ground SE	Oviatt and others (2003); Madsen and others (2015)
DPGNW-5G	Beta-124299	Plant material	312665	4456464	12	1295-1318	9450	40	10572	10814	11056	Dugway Proving Ground NW	Oviatt and others (2003); Madsen and others (2015)
GPNE-7B	Beta-238667	Plant material	299326	4453728	12	1295-1318	9450	90	10439	10769	11099	Granite Peak NE	Madsen and others (2015)
DPGNW-5F	Beta-124298	Plant material	312665	4456464	12	1295-1318	9470 9480	90	10505	10806 10826	11107	Dugway Proving Ground NW Wildcat Mountain NW	Oviatt and others (2003); Madsen and others (2015)
WCMNW-L12-01 GPNE-5A	Beta-154760 Beta-120190	Shell (unid. snails) Plant material	288434 307710	4483326 4452944	12 12	1295-1318 1295-1318	9480	60 40	10572 10680	10826	11080 11080	Granite Peak NE	Madsen and others (2015) Oviatt and others (2003); Madsen and others (2015)
GPNE-7C	Beta-120190 Beta-248473	Plant material	299326	4453729	12	1295-1318	9530	60	10607	10857	11106	Granite Peak NE	Madsen and others (2015)
WCMNW-L5-01	Beta-120199	Shell (unid. snails)	290014	4479465	12	1295-1318	9640	60	10775	10984	11193	Wildcat Mountain NW	Madsen and others (2015)
DPGNW-11C	Beta-135876	Plant material	318818	4450769	12	1295-1318	9660	50	10786	10995	11203	Dugway Proving Ground NW	Madsen and others (2015)
WCMNW-L52-01	Beta-267661	Organic sediment	299508	4473725	12	1295-1318	9680	50	10792	11005	11217	Wildcat Mountain NW	Madsen and others (2015)
DPGNW-1D	Beta-120189	Shell (Lymnaeidae)	309803	4457312	12	1295-1318	9710	60	10793	11017	11241	Dugway Proving Ground NW	Oviatt and others (2003); Madsen and others (2015)
GPNE-7A	Beta-231555	Plant material	300115	4453471	12	1295-1318	9750	40	11110	11176	11241	Granite Peak NE	Madsen and others (2015)
DPGSE-1F WCMSW-3	Beta-121825 Beta-248475	Plant material Plant material	326196 294082	4441641 4468753	12 12	1295-1318 1295-1318	9770 9800	50 60	11105 11102	11182 11218	11259 11333	Dugway Proving Ground SE Wildcat Mountain SW	Oviatt and others (2003); Madsen and others (2015) Madsen and others (2015)
WCM-L54-07	Beta-236938	Shell (Physa)	300138	4479844	12	1295-1318	9830	60	11162	11278	11393	Wildcat Mountain	Madsen and others (2015)
DPGNW-5C	Beta-119847	Plant material	312665	4456464	12	1295-1318	9850	90	10904	11302	11699	Dugway Proving Ground NW	Oviatt and others (2003); Madsen and others (2015)
WCMNW-L18-03	Beta-263307	Organic sediment	289940	4477165	12	1295-1318	9870	50	11199	11297	11395	Wildcat Mountain NW	Madsen and others (2015)
DPGSE-2B	Beta-135251	Plant material	328059	4437155	12	1295-1318	9880	40	11213	11301	11389	Dugway Proving Ground SE	Oviatt and others (2003); Madsen and others (2015)
DPGNW-12A	Beta-144237	Plant material	318687	4451198	12	1295-1318	9920	80	11201	11453	11704	Dugway Proving Ground NW	Oviatt and others (2003); Madsen and others (2015)
DPGSE-3B	Beta-135252	Shell (Anodonta)	324603	4442724	12	1295-1318	9950	90 50	11208	11484	11760	Dugway Proving Ground SE	Oviatt and others (2003); Madsen and others (2015)
WCM-L54-08 GPNE-8A	Beta-236939 Beta-238669	Shell (Lymnaeidae) Plant material	300138 298869	4479844 4457120	12 12	1295-1318 1295-1318	9960 10000	40	11244	11432 11487	11619 11700	Wildcat Mountain Granite Peak NE	Madsen and others (2015) Madsen and others (2015)
WCMNW-L18-01	Beta-179083	Organic sediment	289898	4477519	12	1295-1318	10000	80	11240	11526	11811	Wildcat Mountain NW	Oviatt and others (2003); Madsen and others (2015)
WCMNW-L51-02	Beta-267659	Organic sediment	299658	4476470	12	1295-1318	10030	50	11294	11528	11762	Wildcat Mountain NW	Madsen and others (2015)
DPGNW-11B	Beta-144507	Plant material	318818	4450769	12	1295-1318	10060	90	11271	11620	11969	Dugway Proving Ground NW	Madsen and others (2015)
GPNE-9	Beta-221779	Plant material	298426	4453818	12	1295-1318	10130	80	11360	11710	12060	Granite Peak NE	Madsen and others (2015)
WCMNW-L21-01	Beta-267657	Organic sediment	289898	4477519	12	1295-1318	10140	50	11411	11725	12038	Wildcat Mountain NW	Madsen and others (2015)
DPGNW-11A DPGSE-1B	Beta-144506 Beta-123082	Plant material Plant material	318818 326196	4450769 4441641	12 12	1295-1318 1295-1318	10170 10180	50	11404 11628	11762 11851	12120 12074	Dugway Proving Ground NW Dugway Proving Ground SE	Oviatt and others (2003); Madsen and others (2015) Oviatt and others (2003); Madsen and others (2015)
DPGNW-11F	Beta-144508	Plant material	318818	4450769	12	1295-1318	10220	60	11642	11900	12158	Dugway Proving Ground NW	Oviatt and others (2003), Madsen and others (2015) Oviatt and others (2003); Madsen and others (2015)
WCMNW-L18-02	Beta-263305	Organic sediment	289832	4477461	12	1295-1318	10220	80	11506	11943	12380	Wildcat Mountain NW	Madsen and others (2015)
WCMNW-L51-03	Beta-267660	Organic sediment	299658	4476470	12	1295-1318	10250	50	11762	12062	12362	Wildcat Mountain NW	Madsen and others (2015)
GPNE-8B	Beta-238668	Plant material	298869	4457120	12	1295-1318	10290	50	11829	12105	12381	Granite Peak NE	Madsen and others (2015)
WCMNW-L18-04	Beta-263308	Organic sediment	289940	4477165	12	1295-1318	10320	60	11839	12122	12404	Wildcat Mountain NW	Madsen and others (2015)
GPNW-4A	Beta-248474	Plant material	290623	4457285	12	1295-1318	10460	60	12111	12337	12562	Granite Peak NW	Madeen and others (2015)
WCM-L53-02 WCMNW-L10-02	Beta-267664 Beta-237010	Organic sediment	299765	8365044 4480874	12	1295-1318	10570	40	12422	12541	12659 12687	Wildcat Mountain Wildcat Mountain NW	Madsen and others (2015)
WCMSE-1A	Beta-168834	Shell (unid. snails) Shell (unid. snails)	290324 302960	4466682	12 12	1295-1318 1295-1318	10570 10590	60 40	12403 12428	12545 12555	12682	Wildcat Mountain SE	Madsen and others (2015) Madsen and others (2015)
GPNW-4B	Beta-249999	Shell (Gyraulus)	290623	4457285	12	1295-1318	10720	60	12571	12651	12730	Granite Peak NW	Madsen and others (2015)
DPGSE-1C	Beta-121823	Plant material	326196	4441641	12	1295-1318	10830	60	12661	12739	12816	Dugway Proving Ground SE	Oviatt and others (2003); Madsen and others (2015)
WCMNW-L29-03	Beta-263310	Shell (Helisoma)	289604	4477210	12	1295-1318	10980	60	12721	12861	13000	Wildcat Mountain NW	Madsen and others (2015)
DPGSE-1A	Beta-119848	Plant material	326196	4441641	12	1295-1318	11010	40	12742	12871	12999	Dugway Proving Ground SE	Oviatt and others (2003); Madsen and others (2015)
WCMSE-1B	Beta-251958	Plant material	302464	4466094	12	1295-1318	11020	60	12738	12886	13034	Wildest Mountain SE	Madeen and others (2015)
WCMSE-1C	Beta-251959	Plant material	303026	4466269	12	1295-1318	11050	70	12764	12913	13061	Wildcat Mountain SE	Madsen and others (2015) Madsen and others (2015)
WCMNW-L29-05 WCMNW-L29-04	Beta-154761 Beta-263311	Shell (unid. snails) Shell (Lymnaeidae)	290032 289604	4478905 4477210	12 12	1295-1318 1295-1318	11080 11090	70 60	12777 12799	12931 12940	13084 13080	Wildcat Mountain NW Wildcat Mountain NW	Madsen and others (2015) Madsen and others (2015)
DPGNW-11D	Beta-203311 Beta-131590	Plant material	318818	4450769	12	1295-1318	11440	50	13153	13280	13406	Dugway Proving Ground NW	Madsen and others (2015)
WCMNW-L18-05	Beta-307887	Organic sediment	289820	4477430	12	1295-1318	11580	40	13302	13394	13486	Wildcat Mountain NW	Madsen and others (2015)
WCMNW-L52-02	Beta-267662	Organic sediment	299508	4473725	12	1295-1318	12430	50	14198	14552	14905	Wildcat Mountain NW	Madsen and others (2015)
WCMNW-L29-01	Beta-263307	Organic sediment	289760	4477180	12	1295-1318	12900	60	15189	15423	15656	Wildcat Mountain NW	Madsen and others (2015)
WCMNW-L21-02	Beta-267657	Organic sediment	289898	4477519	12	1295-1318	13550	60	16106	16335	16564	Wildcat Mountain NW	Madsen and others (2015)
DPGNW-5B	Beta-119846	Charcoal	312665	4456464	12	1295-1318	14140	140	16743	17171	17598	Dugway Proving Ground NW	Madeen and others (2015)
DPGSE-1E CRROS6-BIO****	Beta-121824 Beta-188004	Charcoal shell	326196 341450	4441641 4447620	12 12	1295-1318 ~1326	25180 30600	120 260	28888 34053	29221 34531	29553 35009	Dugway Proving Ground SE Camels Back Ridge NE	Madsen and others (2015) Parsons (2004)
SININOUS BIO	26ta-100004	0.1011	J-7 1-100	1.777.020	L' <u>*</u>	1020	30000	1200	37000	04001	20003	Carrioto Dack Muye NE	. 4100110 (2004)

^{*}UTM coordinates using NAD83 calculated from latitude/longitude measurements in Oviatt (1999), Oviatt and Madsen (2000), Oviatt and Madsen (2001), to nearest 0.1 or 0.01 minutes of a degree and rounded off to nearest 100 m (for 0.1 min.) or 10 m (0.01 min.)

 $^{^{\}star\star}$ altitudes in m; most altitudes are approximate and within the range of 1295-1318 m

^{***}calibrated ages determined using CALIB7.0 (http://calib.qub.ac.uk/calib/; INTCAL13; Reimer and others, 2013); ages are reported to the nearest year as output from CALIB7.0, but should be rounded to the nearest 100 yr for comparisons

^{****}Parsons sample collected from borehole/monitoring well 056B_MW01 at depth of 29 feet

Table 3. Summary of ${}^{40}Ar/{}^{89}Ar$ age analyses from Dugway Proving Ground and adjacent areas.

Map Number	Sample Number	Map Unit	Rock Name	7.5' Quadrangle	Latitude (N) NAD27	Longitude (W) NAD27	Age + 2sd (Ma) ¹	Material Dated	Laboratory ²	Comments	Reference
Trd1	GP081605-6c	Trd	Rhyolite	Granite Peak	40°08'3.7"	113°17'4.9"	7.78 ± 0.05	sanidine	NMGRL	single-crystal laser fusion	UGS & NMGRL, 2007
Trs1	SM071405-11	Trs	Rhyolite	Granite Peak SE	40°03'55.4"	113°16'18.5"	8.20 ± 0.05	sanidine	NMGRL	single-crystal laser fusion	UGS & NMGRL, 2007
Jg2	GP102605-1	Jg	Granite	Granite Peak	40°09'58.2"	113°15'56.2"	13.69 ± 0.12	muscovite	NMGRL	step heating, plateau age	UGS & NMGRL, 2007
Jgd1	GP102605-3	Jgd	Monzonite	Granite Peak SE	40°05'16.2"	113°16'45.9"	15.97 ± 0.04	biotite	NMGRL	step heating, plateau age	UGS & NMGRL, 2007
Jg2	GP102605-1	Jg	Granite	Granite Peak	40°09'58.2"	113°15'56.2"	19.14 ± 0.08	K-feldspar	NMGRL	integrated age	UGS & NMGRL, 2009a
Jgd1	GP102605-3	Jgd	Monzonite	Granite Peak SE	40°05'16.2"	113°16'45.9"	27.13 ± 0.05	K-feldspar	NMGRL	integrated age	UGS & NMGRL, 2009a
Tac3	D-17	Tac	Andesite	Tabbys Peak SW	40°18'39.6"	112°56'36.3"	38.17± 0.47	groundmass concentrate	NMGRL	furnace step-heat	UGS & NMGRL, 2009b
Tid2	D-4	Tid	Dacite	Tabbys Peak SW	40°19'17.9"	112°54'01.1"	38.69 ± 0.10	sanidine	NMGRL	laser total fusion	UGS & NMGRL, 2009b
Trr2	D-48	Trr	Rhyolite	Tabbys Peak	40°25'10.8"	112°58'38.3"	39.18 ± 0.06	sanidine	NIGL	laser total fusion	UGS & NIGL, 2012
Tiac1	D-6	Tiac	Andesite	Wig Mountain	40°20'03.3"	113°01'42.2"	39.55 ± 0.22	groundmass concentrate	NMGRL	furnace step-heat	UGS & NMGRL, 2009b
Tid1	FM083105-1	Tid	Dacite	Camels Back Ridge NE	40°12'08"	112°50'16"	39.56 ± 0.10	biotite	NMGRL	integrated age	UGS & NMGRL, 2009a
Tiac2	D-40	Tiac	Andesite	Tabbys Peak	40°27'47.7"	112°59'13.8"	40.61 ± 0.78	groundmass concentrate	NMGRL	furnace step-heat	UGS & NMGRL, 2009b
Tac5	D-42	Tac	Andesite	Wig Mountain NE	40°26'55.3"	113°01'57.8"	40.66 ± 0.45	groundmass concentrate	NMGRL	furnace step-heat	UGS & NMGRL, 2009b
Tid1	FM083105-1	Tid	Dacite	Camels Back Ridge NE	40°12'08"	112°50'16"	40.95 ± 0.32	hornblende	NMGRL	step-heating, plateau age	UGS & NMGRL, 2009a
Tac1	D-7	Tac	Andesite	Wig Mountain	40°21'37.8"	113°00'04.0"	41.73 ± 0.24	hornblende	NMGRL	furnace step-heat	UGS & NMGRL, 2009b

Notes:

- 1. Results for Jgd1 and Jg2 are considered cooling ages rather than intrusion ages.
- 2. NMGRL is the New Mexico Geochronology Research Laboratory, Socorro, New Mexico.
- 2. NIGL is the Nevada Isotope Geochronology Laboratory, Las Vegas, Nevada

NMGRL reported unreliable age data for samples D-2, D-15, D-25, D-47, as samples were too felsic for good groundmass concentrate analysis and/or were unable to separate any other datable mineral phases.

See UGS & NMGRL (2007, 2009a, 2009b), UGS & NIGL (2012) for complete presentation of data.

Table 4. Summary of U-Pb zircon age analyses from Granite Peak.

Map Number	Sample Number	Map Unit	Rock Name	7.5' Quadrangle	Latitude (N) NAD27	Longitude (W) NAD27	Weighted Average ²³⁸ U/ ²⁰⁶ Pb Age Mean (Ma)
Jgd1	GP102605-3	Jgd	Granodiorite	Granite Peak	40°05'16.2"	113°16'45.9"	149.8 ± 1.3
Jg1	GP081605-9	Jg	Granite porphyry	Granite Peak	40°07'40"	113°18'23"	148.8 ± 1.3

Notes:

 $Analyses\ performed\ by\ Eric\ H.\ Christiansen\ (Brigham\ Young\ University)\ and\ Jeffrey\ D.\ Vervoort\ (Washington\ State\ University).$

Analyses by laser ablation-inductively coupled mass spectrometry.

See Christiansen and Vervoort (2009) for complete presentation of data.

 Table 5. Fossil identifications and ages from Dugway Proving Ground and adjacent areas.

Sample Number	Map Unit	Rock Type	7.5' Quadrangle	Latitude (N) NAD27	Longitude (W) NAD27	Fossil Type	Fauna	Preservation & Abrasion	Calcareous Algae Present	Age
D-77	Psl	biomicrite wackestone	Wig Mountain NE	40°24'05.2"	113°02'06.2"	fusulinid	Parafusulina	Poor	None	early Leonardian
D-74	Psl	biomicrite wackestone	Wig Mountain NE	40°29'06.5"	113°07'07.3"	fusulinid	Parafusulina, Schwagerina	Poor	None	Leonardian
D-60	Pofc	silicified shale	Wig Mountain NE	40°23'25.8"	113°01'16.8"	fusulinid	Schwagerina Iongisimoidea	Poor	None	middle Wolfcampian
D-69	Pofc	biomicrite wackestone	Tabbys Peak	40°27'48.0"	112°59'49.6"	fusulinid	Triticites cf. T. meeki	Good	None	early Wolfcampian
D-75	Pofc	biomicrite mudstone	Tabbys Peak	40°28'10.9"	112°58'46.9"	fusulinid	Triticites cf. T. meeki	Fair	None	early Wolfcampian
D-76	IPobm	biomicrite wackestone	Tabbys Peak	40°29'53.8"	112°56'41.1"	fusulinid	Triticites	Fair	None	Virgilian
D-68	IPobm	biomicrite wackestone	Tabbys Peak	40°23'37.1"	112°59'45.3"	fusulinid	Triticites	Fair	None	Virgilian
D-52	IPobm	biomicrite wackestone	Tabbys Peak SW	40°20'17.8"	112°59'13.6"	fusulinid	Pseudofusulinella, Triticites	Fair	None	early Virgilian
D-57	IPobm	biosparite packstone	Tabbys Peak SW	40°19'31.0"	112°58'13.0"	fusulinid	Triticites cullomensis	Good	None	early Virgilian
D-71	IPobm	biomicrite mudstone	Tabbys Peak	40°23'05.6"	112°59'05.3"	fusulinid	Triticites	Good	None	Missourian
D-78	IPobm	biomicrite wackestone	Tabbys Peak SW	40°20'04.3"	112°58'34.9"	fusulinid	Triticites	Fair	None	Missourian
D-70	IPobp	biomicrite wackestone	Tabbys Peak	40°23'08.4"	112°58'34.7"	fusulinid	Beedeina	Fair	Fragments	early Desmoinesian
D-50	IPowc	crinoidal packstone	Tabbys Peak	40°22'38.9"	112°57'57.4"	conodont	Adetognathus lautus	-	-	latest Mississippian to early Permian

Notes:

Fusulinids identified by A.J. Wells (independent).

Conodonts identified by S.R. Ritter (Brigham Young University).

ledge- to cliff-forming unit; present in footwall of Buckhorn fault in northern Dugway Range; incomplete thickness of 450 feet (140 m).

ACKNOWLEDGMENTS

We thank the following U.S. Army Dugway Proving Ground personnel for logistical and technical assistance with this project: Rachel Quist, Jason Raff, John Woofinden (retired), and also Carl Mandelco, Carl Jorgensen, and Kathy Callister for the Granite Peak mapping project. Thanks to Kathy Vaux and Roger Cannon (U.S. Air Force) who provided reconnaissance access to Wildcat Mountain. Jeff Fitzmayer (Parsons) and David Madsen (Desert Research Institute) provided logistical, technical, and field assistance. Adolph Yonkee (Weber State University), Eric Christiansen (Brigham Young University), and Douglas Stoeser (U.S. Geological Survey) provided technical assistance for the Granite Peak mapping. Eric Christiansen (Brigham Young University) and Jeff Vervoort and Garret Hart (Washington State University) performed the U-Pb zircon age and isotopic analyses of rocks from Granite Peak, while Eric and his student Bryce Jensen conducted petrographic and geochemical analyses. The New Mexico Geochronology Research Laboratory and Nevada Isotope Geochronology Laboratory conducted the 40Ar/39Ar dating. Barbara Nash (University of Utah) and Elmira Wan (USGS) conducted analyses of basaltic ash. The late John Welsh contributed to the understanding of Permian-Pennsylvanian strata of this region. A.J. Wells (independent paleontologist) identified fusulinids and reviewed Maurer's fusulinid data. Scott Ritter (Brigham Young University) identified conodonts from Pennsylvanian strata. We thank UGS colleagues Robert Biek, Grant Willis, Kent Brown, Paul Kuehne, Buck Ehler, and Carl Ege for contributions to the Granite Peak and Sapphire Mountain area mapping. Dave Miller and Victoria Langenheim (both USGS) provided insights on structure and geophysics. UGS staff Robert Biek, Grant Willis, Robert Ressetar, and Michael Hylland reviewed and improved this map over several stages, Jon King and Christian Hardwick provided some technical assistance, while James Parker, Lori Douglas, Jay Hill, Basia Matyjasik, and Buck Ehler assisted in preparation of the map and figures. Kent Brown (UGS) compiled the GIS data.

REFERENCES

- Armin, R.A., and Moore, W.J., 1981, Geology of the southeastern Stansbury Mountains and southern Onaqui Mountains, Tooele County, Utah: U.S. Geological Survey Open-File Report 81-247, 28 p., scale 1:48,000.
- Barnhard, T.P., and Dodge, R.L., 1988, Map of fault scarps formed on unconsolidated sediments, Tooele 1° x 2°quadrangle, northwestern Utah: U.S. Geological Survey Miscellaneous Field Studies Map MF-1990, scale 1:250,000.

- Best, M.H., and Christiansen, E.H., 1991, Limited extension during peak Tertiary volcanism, Great Basin of Nevada and Utah: Journal of Geophysical Research, v. 96, p. 13,509–13,528.
- Best, M.H., Christiansen, E.H., Deino, A.L., Gromme, C.S., McKee, E.H., and Noble, D.C., 1989, Eocene through Miocene volcanism in the Great Basin of the western United States, *in* Chapin, C.E., and Zidek, J., editors, Field excursions to volcanic terranes in the western United States: New Mexico Bureau of Mines and Mineral Resources Memoir 47, p. 91–133.
- Best, M.H., McKee, E.H., and Damon, P.E., 1980, Space-time-composition patterns of late Cenozoic mafic volcanism, southwestern Utah and adjoining areas: American Journal of Science, v. 280, p. 1035–1050.
- Black, B.D., Hecker, S., Hylland, M.D., Christenson, G.E., and McDonald, G.N., 2003, Quaternary fault and fold database and map of Utah: Utah Geological Survey Map 193DM, scale 1:500,000, CD.
- Blackett, R.E., and Wakefield, S., compilers, 2004, Geothermal resources of Utah, 2004—a digital atlas of Utah's geothermal resources: Utah Geological Survey Open-File Report 431DM, CD.
- Bolke, E.L., and Sumsion, C.T., 1978, Hydrologic reconnaissance of the Fish Springs Flat area, Tooele, Juab, and Millard Counties, Utah: State of Utah Department of Natural Resources Technical Publication No. 64, 55 p.
- Bronk Ramsey, C., 2009, Bayesian analysis of radiocarbon dates: Radiocarbon, v. 51, no. 1, p. 337–360.
- Budding, K.E., Eldredge, S.N., and Mabey, D.R., 1984, Geologic cross sections from west-central Utah: Utah Geological and Mineral Survey Open-File Report 44, 71 p.
- Bullock, K.C., 1976, Fluorite occurrences in Utah: Utah Geological and Mineral Survey Bulletin 110, 89 p.
- Camilleri, P., Yonkee, W.A., Coogan, J.C., DeCelles, P.G., McGrew, A., and Wells, M., 1997, Hinterland to foreland transect through the Sevier orogeny, NE Nevada to SW Wyoming—structural style, metamorphism, and kinematic history of a large contractional orogenic wedge, *in* Link, P.K., and Kowallis, B.J., editors, Proterozoic to Recent stratigraphy, tectonics, and volcanology, Utah, Nevada, southern Idaho and central Mexico: Brigham Young University Geology Studies, v. 42, part 1, p. 297–309.
- Chamberlain, C.K., and Clark, D.L., 1973, Trace fossils and conodonts as evidence for deep-water deposits in the Oquirrh basin of central Utah: Journal of Paleontology, v. 47, no. 4, p. 663–668.
- Christie-Blick, N., 1982, Upper Proterozoic and Lower Cambrian rocks of the Sheeprock Mountains—regional correlation and significance: Geological Society of America Bulletin, v. 93, no. 8, p. 735–750.

Christiansen, E.H., Baxter, N., Ward, T., Zobell, E., Chandler, M.R., Dorais, M.J., Kowallis, B.J., Hart, G.L., and Clark, D.L., 2007a, Cenozoic volcanism in the southern Lake Mountains, central Utah, *in* Willis, G.C., Hylland, M.D., Clark, D.L., and Chidsey, T.C., Jr., editors, Central Utah—diverse geology of a dynamic landscape: Utah Geological Association Publication 35, p. 123–142.

- Christiansen, E.H., Jensen, B., Clark, D.L., Biek, R.F., Hart, G.L., and Vervoort, J.D., 2007b, A-type granite(?) of Late Jurassic age, western Utah, USA [abs.]: Goldschmidt Conference Abstracts 2007, Cologne, Germany, p. A173.
- Christiansen, E.H., and Vervoort, J.D., 2009, U-Pb geochronology results for the Granite Peak quadrangle, Utah: Utah Geological Survey Open-File Report 546, variously paginated, also available online, http://geology.utah.gov/ online/ofr/ofr-546.pdf.
- Christiansen, R.L., and McKee, E.H., 1978, Late Cenozoic volcanic and tectonic evolution of the Great Basin and Columbia intermontaine regions: Geological Society of America Memoir 152, p. 283–311.
- Christiansen, R.L., and Yeats, R.S., 1992, Post-Laramide geology the U.S. Cordilleran region, *in* Burchfiel, B.C., Lipman, P.W., and Zoback, M.L., editors, The Cordilleran orogeny—conterminous U.S.: Geological Society of America, The Geology of North America, v. G-3, p. 261–406.
- Clark, D.L., 2015, Whole-rock geochemical data for Dugway Proving Ground and adjacent areas, Tooele County, Utah: Utah Geological Survey Open-File Report 645, 3 pages, also available online, http://geology.utah.gov/online/ofr/ ofr-645.pdf.
- Clark, D.L., Biek, R.F., Willis, G.C., Brown, K.D., Kuehne, P.A., Ehler, J.B., and Ege, C.L., 2009, Geologic map of the Granite Peak and Sapphire Mountain area, U.S. Army Dugway Proving Ground, Tooele County, Utah: Utah Geological Survey Map 238, scale 1:24,000, CD.
- Clark, D.L., and Christiansen, E.H., 2006, Granite Peak Mountain—a geologic mystery revealed: Utah Geological Survey, Survey Notes, v. 38, no. 3, p. 1–2.
- Clark, D.L., Kirby, S.M., and Oviatt, C.G., 2012, Interim geologic map of the Rush Valley 30' x 60' quadrangle, Tooele, Utah and Salt Lake Counties, Utah: Utah Geological Survey Open-File Report 593, 65 p., 2 plates, scale 1:62,500, CD.
- Clark, D.L., Kirby, S.M., and Oviatt, C.G., in review, Geologic map of the Rush Valley 30' x 60' quadrangle, Tooele, Utah and Salt Lake Counties, Utah: Utah Geological Survey Map, scale 1:62,500.
- Constenius, K.N., 1996, Late Paleogene extensional collapse of the Cordilleran foreland fold and thrust belt: Geological Society of America Bulletin, v. 108, p. 20–39.
- Constenius, K.N., Clark, D.L., King, J.K., and Ehler, J.B., 2011, Interim geologic map of the Provo 30' x 60' quadrangle, Utah, Wasatch, and Salt Lake Counties, Utah:

- Utah Geological Survey Open-File Report 586DM, 42 p., 2 plates, scale 1:62,500, DVD.
- Constenius, K.N., Esser, R.P., and Layer, P.W., 2003, Extensional collapse of the Charleston-Nebo salient and its relationship to space-time variations in Cordilleran orogenic belt tectonism and continental stratigraphy, *in* Raynolds, R.G., and Flores, R.M., editors, Cenozoic Systems of the Rocky Mountains Region: Denver, Colorado, Rocky Mountain Section SEPM (Society for Sedimentary Geology), p. 303–343.
- Cook, K.L., Bankey, V., Mabey, D.R., and DePangher, M., 1989, Complete Bouguer gravity anomaly map of Utah: Utah Geological and Mineral Survey Map 122, scale 1:500,000.
- Crittenden, M.D., Jr., 1963, New data on the isostatic deformation of Lake Bonneville: U.S. Geological Survey Professional Paper 454-E, 31 p.
- Currey, D.R., 1982, Lake Bonneville—selected features of relevance to neotectonic analysis: U.S. Geological Survey Open-File Report 82-1070, 30 p., 1 plate, scale 1:500,000.
- Dean, L.E., 1976, Eolian sand dunes of the Great Salt Lake Desert region, Utah: Salt Lake City, University of Utah, M.A. thesis, 138 p.
- Dean, L.E., 1978, Eolian sand dunes of the Great Salt Lake basin: Utah Geology, v. 5, no. 2, p. 103–111.
- DeCelles, P.G., 2004, Late Jurassic to Eocene evolution of the Cordilleran thrust belt and foreland basin system, western U.S.A.: American Journal of Science, v. 304, p. 105–168.
- DeCelles, P.G., and Coogan, J.C., 2006, Regional structure and kinematic history of the Sevier fold-and-thrust belt, central Utah: Geological Society of America Bulletin, v. 118, p. 841–864.
- Doelling, H.H., 1964, Geology of the northern Lakeside Mountains and the Grassy Mountains and vicinity, Tooele and Box Elder Counties, Utah: Salt Lake City, University of Utah, Ph.D. dissertation, 354 p., 5 plates, scale 1:31,680.
- Faulds, J.E., and Varga, R.J., 1998, The role of accommodation zones and transfer zones in the regional segmentation of extended terranes, *in* Faulds, J.E., and Stewart, J.H., editors, Accommodation zones and transfer zones—the regional segmentation of the Basin and Range Province: Geological Society of America Special Paper 323, p. 1–45.
- Fitzmayer, J., Larsen, D, Braxton, D, and Staes, E., 2004, Hydrogeology of Government Creek Basin, Dugway, Utah, with a recommended practical approach to ground-water management in arid, saline regions of the Great Basin, *in* Spangler, L.E., editor, Ground water in Utah—resource, protection, and remediation: Utah Geological Association Publication 31, p. 161–178.

- Fowkes, E.J., 1964, Pegmatites of Granite Peak Mountain, Tooele County, Utah: Brigham Young University Geology Studies, v. 11, p. 97–127.
- Gates, J.S., and Druer, S.A., 1981, Hydrologic reconnaissance of the southern Great Salt Lake Desert and summary of the hydrology of west-central Utah: Utah Department of Natural Resources Technical Publication 71, 55 p., 4 plates.
- Geomatrix Consultants, Inc., 2001, Fault evaluation study and seismic hazard assessment at the Private Fuel Storage facility, Skull Valley, Utah (final report, volume I-III), prepared for Stone & Webster Engineering Corporation, Denver, Colorado.
- Gilbert, G.K., 1890, Lake Bonneville: U.S. Geological Survey Monograph 1, 438 p.
- Godsey, H.S., Oviatt, C.G., Miller, D.M., and Chan, M.A., 2011, Stratigraphy and chronology of offshore to near-shore deposits associated with the Provo shoreline, Pleistocene Lake Bonneville, Utah, USA: Palaeogeography, Palaeoclimatology, Palaeoecology, v. 310, p. 442–450.
- Gutschick, R.C., Sandberg, C.A., and Sando, W.J., 1980, Mississippian shelf margin and carbonate platform from Montana to Nevada, *in* Fouch, T.D., and Magathan, E.R., editors, Paleozoic paleogeography of the west-central United States: Rocky Mountain Paleogeography Symposium 1, Rocky Mountain Section Society of Economic Paleontologists and Mineralogists, Denver, Colorado, June 1980, p. 111–128.
- Hintze, L.F., 1959, Ordovician regional relationships in northcentral Utah and adjacent areas, in Williams, N.C., editor, Guidebook to the geology of the Wasatch and Uinta Mountains transition area: Intermountain Association of Petroleum Geologists Tenth Annual Field Conference Guidebook, p. 46–53.
- Hintze, L.F., 1980, Preliminary geologic map of the Fish Springs NE and Fish Springs SE quadrangles, Juab and Tooele Counties, Utah: U.S. Geological Survey Miscellaneous Field Studies Map MF-1147, scale 1:24,000.
- Hintze, L.F., and Kowallis, B.J., 2009, Geologic history of Utah: Brigham Young University Geology Studies, Special Publication 9, 225 p.
- Hood, J.W., and Waddell, K.M., 1968, Hydrologic reconnaissance of Skull Valley, Utah: State of Utah Department of Natural Resources Technical Publication No. 18, 55 p.
- Hurlow, H., Kirby, S., Jordan, J.L., Inkenbrandt, P., Wallace, J., Lowe, M., Thomas, K., and Sabbah, W., 2014, Hydrogeologic studies and groundwater monitoring in Snake Valley and adjacent hydrographic areas, west-central Utah and east-central Nevada: Utah Geological Survey Bulletin 135, 269 p., 4 plates.
- Jensen, B., Christiansen, E.H., Clark, D.L., Biek, R.F., Hart, G.L., and Vervoort, J.D., 2007, The Granite Peak intrusion—an A-type(?) granite of Late Jurassic age in west-

- ern Utah [abs.]: Geological Society of America Abstracts with Programs, v. 39, no. 6, p. 407.
- Johnson, J.B., Jr., and Cook, K.L., 1957, Regional gravity survey of parts of Tooele, Juab, and Millard Counties, Utah: Geophysics, v. 22, no. 1, p. 48–61.
- Jordan, T.E., and Douglass, R.C., 1980, Paleogeography and structural development of the Late Pennsylvanian to Early Permian Oquirrh basin, northwestern Utah, *in* Paleozoic paleogeography of the west-central United States: Rocky Mountain Section, Society of Economic Paleontologists and Mineralogists, Denver, p. 217–238.
- Kelley, D.L., Arbogast, B.F., Adrian, B.M, and Yambrick, R.A., 1987, Analytical results of rock samples and revised geologic map of the Dugway mining district, Tooele County, Utah: U.S. Geological Survey Open-File Report 87-299, 27 p., 1 plate, scale 1:12,000.
- Kelley, D.L., and Yambrick, R.A., 1988, Map showing wall-rock alteration and geology of the Dugway mining district, northern Dugway Range, Tooele County, Utah: U.S. Geological Survey Miscellaneous Field Studies Map MF-2045, scale 1:12,000.
- Klatt, H.R., 2006, Copper-gold and other polymetallic mineralization at the Dugway mining district, northern Dugway Range, eastern Great Basin, Utah, *in* Harty, K.M., and Tabet, D.E., editors, Geology of northwest Utah: Utah Geological Association Publication 34, 36 p.
- Klausmeier, C.A., 1999, Regular and irregular patterns in semiarid vegetation: Science, v. 284, p. 1826–1828.
- Laes, D.Y.M., Krahulec, K.A., and Ballantyne, G.H., compilers, 1997, Geologic map of the Oquirrh Mountains, Utah, *in* John, D.A., and Ballantyne, G.H., editors, Geology and ore deposits of the Oquirrh and Wasatch Mountains, Utah: Society of Economic Geologists Guidebook Series, v. 29, scale 1:62,500.
- LeBas, M.J., LeMaitre, R.W., Streckheisen, A., and Zenettin, B., 1986, A chemical classification of volcanic rocks based on the total alkali-silica diagram: Journal of Petrology, v. 27, p. 745–750.
- Lindsey, D.A., 1979, Geologic map and cross-sections of Tertiary rocks in the Thomas Range and northern Drum Mountains, Juab County, Utah: U.S. Geological Survey Miscellaneous Investigations Series Map I-1176, scale 1:62,500.
- Madsen, D.B., 2001, Environmental change and human habitation along the Old River Bed, Tooele County: Utah Geological Survey, Survey Notes, v. 33, no. 1, p. 6–7.
- Madsen, D.B., Oviatt, C.G., Young, D.C., and Page, D., 2015,
 Chapter 3—Old River Bed delta geomorphology and chronology, *in* Madsen, D.B., Schmitt, D.N., and Page,
 D., editors, The Paleoarchaic occupation of the Old River Bed delta: University of Utah Press, University of Utah Anthropological Papers No. 128.

Malan, P.O., 1989, Structural history of the southern half of the Gold Hill mining district, Tooele County, Utah: Pocatello, Idaho State University, M.S. thesis, 62 p., 2 plates, scale 1:24,000.

- Maurer, R.E., 1970, Geology of the Cedar Mountains, Tooele County, Utah: Salt Lake City, University of Utah, Ph.D. dissertation, 184 p., 10 plates, scale 1:43,700.
- Middlemost, E.A.K., 1994, Naming materials in the magma/ igneous rock system: Earth-Science Review, v. 37, p. 215–224.
- Miller, D.M., 1991, Mesozoic and Cenozoic tectonic evolution of the northeastern Great Basin, in Buffa, R.H., and Coyner, A.R., editors, Great Basin Symposium, Geology and Ore Deposits of the Great Basin, field trip guidebook compendium, volume 1: Geological Society of Nevada, p. 202–228.
- Miller, D.M., Clark, D.L., Wells, M.L., Oviatt, C.G., Felger, T.J., and Todd, V.R., 2012, Progress report geologic map of the Grouse Creek 30' x 60' quadrangle and Utah part of the Jackpot 30' x 60' quadrangle, Box Elder County, Utah, and Cassia County, Idaho (year 3 of 4): Utah Geological Survey Open-File Report 598, 1 plate, 31 p., scale 1:62,500, CD.
- Miller, D.M., Felger, T.J., and Langenheim, V.E., in preparation, Geologic map of the Newfoundland Mountains 30' x 60' quadrangle and part of the adjacent Wells 30' x 60' quadrangle, Box Elder County, Utah: Utah Geological Survey Map, scale 1:62,500.
- Miller, D.M., Oviatt, C.G., and McGeehin, J.P., 2013, Stratigraphy and chronology of Provo shoreline deposits and lake-level implications, Late Pleistocene Lake Bonneville, eastern Great Basin, USA: Boreas, v. 42, p. 342–361.
- Moore, W.J., and McKee, E.H., 1983, Phanerozoic magmatism and mineralization in the Tooele 1° x 2° quadrangle, Utah, *in* Miller, D.M., Todd, V.R., and Howard, K.A., editors, Tectonic and stratigraphic studies in the eastern Great Basin: Geological Society of America Memoir 157, p. 183–190.
- Moore, W.J., and Sorensen, M.L., 1977, Reconnaissance geologic map of northern Simpson Mountains, Davis Mountain, and adjacent areas, Tooele County, Utah: U.S. Geological Survey Miscellaneous Field Studies Map MF-905, 1 plate, scale 1:48,000.
- Moore, W.J., and Sorensen, M.L., 1979, Geologic map of the Tooele 1° x 2° quadrangle, Utah: U.S. Geological Survey Miscellaneous Investigations Series Map I-1132, scale 1:250,000.
- Morris, H.R., 1987, Preliminary geologic structure map of the Delta 2o quadrangle and adjacent areas, west-central Utah: U.S. Geological Survey Open-File Report 87-189, scale 1:250,000.
- Murchison, S.B., 1989, Fluctuation history of Great Salt Lake, Utah during the last 13,000 years: Salt Lake City, University of Utah, Ph.D. dissertation 137 p.

Nolan, T.B., 1935, The Gold Hill mining district, Utah: U.S. Geological Survey Professional Paper 177, 172 p., 1 plate, scale 1:62,500.

- Oviatt, C.G., 1987, Lake Bonneville stratigraphy at the Old River Bed: American Journal of Science, v. 287, p. 383–398.
- Oviatt, C.G., 1991, Quaternary geology of Fish Springs Flat, Juab County, Utah: Utah Geological Survey Special Study 77, 16 p., 1 plate, scale 1:50,000.
- Oviatt, C.G., 2014, The Gilbert episode in the Great Salt Lake basin, Utah: Utah Geological Survey Miscellaneous Publication 14-3, 20 p.
- Oviatt, C.G., 2015, Chronology of Lake Bonneville, 30,000 to 10,000 yr B.P.: Quaternary Science Reviews, v. 110, p. 166–171.
- Oviatt, C.G., Currey, D.R., and Miller, D.M., 1990, Age and paleoclimatic significance of the Stansbury shoreline of Lake Bonneville, northeastern Great Basin: Quaternary Research, v. 33, p. 291–305.
- Oviatt, C.G., Currey, D.R., and Sack, D., 1992, Radiocarbon chronology of Lake Bonneville, eastern Great Basin, USA: Palaeogeography, Palaeoclimatology, Palaeoecology, v. 99, p. 225–241.
- Oviatt, C.G., 1999, Surficial deposits and late Quaternary history of Dugway Proving Ground, Utah—preliminary notes: Unpublished report, manuscript on file with Environmental Directorate, Dugway Proving Ground.
- Oviatt, C.G., and Madsen, D.B., 2000, Surficial deposits and late Quaternary history of Dugway Proving Ground, Utah progress report: Unpublished report, manuscript on file with Environmental Directorate, Dugway Proving Ground.
- Oviatt, C.G., and Madsen, D.B., 2001, Surficial deposits and late Quaternary history of Dugway Proving Ground, Utah progress report: Unpublished report, manuscript on file with Environmental Directorate, Dugway Proving Ground.
- Oviatt, C.G., Madsen, D.B., and Schmitt, D.N., 2003, Late Pleistocene and early Holocene rivers and wetlands in the Bonneville basin of western North America: Quaternary Research, v. 60 p. 200–210.
- Oviatt, C.G., and Nash, B.P., 2014, The Pony Express basaltic ash—a stratigraphic marker in Lake Bonneville sediments, Utah: Utah Geological Survey Miscellaneous Publication 14-1, 10 p.
- Oviatt, C.G., Sack, D., and Felger, T.J., 1994, Quaternary geologic map of the Old River Bed and vicinity, Millard, Juab, and Tooele Counties, Utah: Utah Geological Survey Map 161, 24 p., 1 plate, scale 1:62,500.
- Page, D., 2008, Fine-grained volcanic toolstone sources and early use in the Bonneville basin of western Utah and eastern Nevada: Reno, University of Nevada, M.S. thesis, 204 p.
- Pan-American Center for Earth and Environmental Studies (PACES), 2012, North American Gravity and Magnetic

- Database: Online, University of Texas, El Paso http://irpsrvgis08.utep.edu/viewers/Flex/GravityMagnetic/GravityMagnetic CyberShare/, accessed September 17, 2012.
- Parsons, 2004, Final hydrogeological assessment and regional groundwater management plan, Dugway Proving Ground, Dugway, Utah, Volume I, Ditto Groundwater Management Area: Salt Lake City, Utah, consultant's report prepared for U.S. Army Corps of Engineers, Sacramento District, 243 p., 6 plates.
- Parsons, 2007a, Final hydrogeological assessment and regional groundwater management plan, Dugway Proving Ground, Dugway, Utah, Volume II, Carr Groundwater Management Area: Salt Lake City, Utah, consultant's report prepared for U.S. Army Corps of Engineers, Sacramento District, 285 p., 1 plate.
- Parsons, 2007b, Final hydrogeological assessment and regional groundwater management plan, Dugway Proving Ground, Dugway, Utah, Volume III, Downrange Groundwater Management Area: Salt Lake City, Utah, consultant's report prepared for U.S. Army Corps of Engineers, Sacramento District, 157 p., 1 plate.
- Parsons, 2007c, Final hydrogeological assessment and regional groundwater management plan, Dugway Proving Ground, Dugway, Utah, Volume IV, English Village Groundwater Management Area: Salt Lake City, Utah, consultant's report prepared for U.S. Army Corps of Engineers, Sacramento District, 164 p., 2 plates.
- Reimer, P.J., Bard, E., Bayliss, A., Beck, J.W., Blackwell, P.G., Ramsey, C.B., Grootes, P.M., Guilderson, T.P., Haflidason, H., Hajdas, I., Hatté, C., Heaton, T.J., Hoffmann, D.L., Hogg, A.G., Hughen, K.A., Kaiser, K.F., Kromer, B., Manning, S.W., Niu, M., Reimer, R.W., Richards, D.A., Scott, E.M., Southon, J.R., Staff, R.A., Turney, C.S.M., and van der Plicht, J., 2013, IntCal13 and Marine 13 radiocarbon age calibration curves 0–50,000 years cal BP: Radiocarbon, v. 55, no. 4, p. 1869–1887.
- Rigby, J.K., 1959, Upper Devonian unconformity in central Utah: Geological Society of America Bulletin, v. 70, p. 207–218.
- Robinson, J.P., 1993, Provisional geologic map of the Gold Hill quadrangle, Tooele County, Utah: Utah Geological Survey Map 140, 19 p., scale 1:24,000.
- Rodgers, D.W., 1989, Geologic map of the Deep Creek Mountains Wilderness Study Area, Tooele and Juab Counties, Utah: U.S. Geological Survey Miscellaneous Field Studies Map MF-2099, scale 1:50,000.
- Rowley, P.D., 1998, Cenozoic transverse zones and igneous belts in the Great Basin, western United States—their tectonic and economic implications, *in* Faulds, J.E., and Stewart, J.H., editors, Accomodation zones and transfer zones—the regional segmentation of the Basin and Range Province: Geological Society of America Special Paper 323, p. 195–228.

- Rowley, P.D., Dixon, G.L., Burns, A.G., and Collins, C.A., 2009, Geology and hydrogeology of the Snake Valley area, western Utah and eastern Nevada, *in* Tripp, B.T., Krahulec, K., and Jordan, J.L., editors, Geology and Geologic Resources and Issues of western Utah: Utah Geological Association Publication 38, p. 251–269, 1 plate, scale 1:250,000.
- Sack, D., 1993, Quaternary geologic map of Skull Valley, Tooele County, Utah: Utah Geological Survey Map 150, 16 p., 1 plate, scale 1:100,000.
- Saltus, R.W., and Jachens, R.C., 1995, Gravity and basindepth maps of the Basin and Range Province, western United States: U.S. Geological Survey Geophysical Investigation Map 1012, scale 1:2,500,000.
- Sandberg, C.A., and Gutschick, R.C., 1984, Distribution, microfauna, and source-rock potential of Mississippian Delle Phosphatic Member of Woodman Formation and equivalents, Utah and adjacent states, in Woodward, J., Meissner, F.F., and Clayon, J.L., editors, Hydrocarbon source rocks of the Greater Rocky Mountain region: Denver, Colorado, Rocky Mountain Association of Geologists, p. 135–178.
- Shaver, M., 1997, Discovering early American lifestyles on Dugway Proving Grounds: Utah Geological Survey, Survey Notes, v. 30, no. 1, p. 1–3.
- Staatz, M.H., 1972, Geologic map of the Dugway Proving Ground SW quadrangle, Tooele County, Utah: U.S. Geological Survey Map CQ-992, scale 1:24,000.
- Staatz, M.H., and Carr, W.J., 1964, Geology and mineral deposits of the Thomas and Dugway Ranges, Juab and Tooele Counties, Utah: U.S. Geological Survey Professional Paper 415, 188 p., 9 plates.
- Steiger, J.I., and Freethey, G.W., 2001, Groundwater hydrology of Dugway Proving Ground and adjoining area, Tooele and Juab Counties, Utah: U.S. Geological Survey Water-Resources Investigations Report 00-4240, 2 plates.
- Stein, H.J., Bankey, V., Cunningham, C.G., Zimbelman, D.R., Brickey, D.W., Shubat, M., Campbell, D.L., and Podwysocki, M.H., 1989, Tooele 1° x 2° quadrangle, northwest Utah—a CUSMAP preassessment study: U.S. Geological Survey Open-File Report 89-0467, 134 p., 22 plates.
- Stephens, J.C., and Sumsion, C.T., 1978, Hydrologic reconnaissance of the Dugway Valley-Government Creek area, west-central Utah: State of Utah Department of Natural Resources Technical Publication No. 59, 42 p.
- Stewart, J.H., 1998, Regional characteristics, tilt domains, and extensional history of the late Cenozoic Basin and Range Province, western North America, *in* Faulds, J.E., and Stewart, J.H., editors, Accomodation zones and transfer zones—the regional segmentation of the Basin and Range Province: Geological Society of America Special Paper 323, p. 47–74.

Stokes, W.L., compiler, 1963, Geologic map of northwest Utah: Utah State Land Board, scale 1:250,000.

- Tooker, E.W., 1983, Variations in structural style and correlation of thrust plates in the Sevier foreland thrust belt, Great Salt Lake area, Utah, *in* Miller, D.M., editor, Tectonic and stratigraphic studies in the eastern Great Basin: Geological Society of America Memoir 157, p. 61–73.
- Tooker, E.W., and Roberts, R.J., 1970, Upper Paleozoic rocks in the Oquirrh Mountains and Bingham mining district, Utah, with a section on biostratigraphy and correlation by Gordon, M., Jr., and Duncan, H.M.: U.S. Geological Survey Professional Paper 629-A, 76 p.
- Tripp, B.T., Shubat, M.A., Bishop, C.E., Blackett, R.E., and Gloyn, R.W., 1989, Mineral occurrences of the Tooele 1° x 2° quadrangle and part of the Elko 1° x 2° quadrangle, west-central Utah: Utah Geological and Mineral Survey Open-File Report 153, 85 p., 3 plates, scale 1:48,000.
- Utah Geological Survey, 2000, Human occupation along the Old River Bed: Utah Geological Survey, Survey Notes, v. 32, no. 2, p. 7.
- Utah Geological Survey and Apatite to Zircon, Inc. (UGS & AtoZ), 2013, U-Pb zircon geochronology results for the Davis Knolls, Faust, Ophir, and Vernon quadrangles, Utah: Utah Geological Survey Open-File Report 608, variously paginated, also available online, http://geology.utah.gov/online/ofr/ofr-608.pdf.
- Utah Geological Survey and Nevada Isotope Geochronology Laboratory (UGS & NIGL), 2012, 40 Ar/39 Ar geochronology results for the Gooseberry Creek, Haycock Mountain, Mercur, Stockton, and Tabbys Peak quadrangles, Utah: Utah Geological Survey Open-File Report 590, variously paginated, also available online, http://geology.utah.gov/online/ofr/ofr-590.pdf.
- Utah Geological Survey and New Mexico Geochronology Research Laboratory (UGS & NMGRL), 2007, 40 Ar/39 Ar geochronology results for the Soldiers Pass, Granite Peak, Granite Peak SE, Camels Back Ridge NE, Flat Top, Blind Lake, and Deer Creek Lake quadrangles, Utah: Utah Geological Survey Open-File Report 504, variously paginated, also available online, http://geology.utah.gov/online/ofr/ofr-504.pdf.
- Utah Geological Survey and New Mexico Geochronology Research Laboratory (UGS & NMGRL), 2009a, 40 Ar/39 Ar geochronology results for the Granite Peak, Granite Peak SE, and Camels Back Ridge NE quadrangles, Utah: Utah Geological Survey Open-File Report 542, variously paginated, also available online, http://geology.utah.gov/online/ofr/ofr-542.pdf.
- Utah Geological Survey and New Mexico Geochronology Research Laboratory (UGS & NMGRL), 2009b, 40 Ar/39 Ar geochronology results for the Blind Lake, Deer Creek Flat, Flat Top, Henrie Knolls, Tabbys Peak, Tabbys Peak SW, Wig Mountain, and Wig Mountain NE quadrangles,

- Utah: Utah Geological Survey Open-File Report 547, variously paginated, also available online, http://geology.utah.gov/online/ofr/ofr-547.pdf.
- Wakelin-King, G.A., 1999, Banded mosaic ("tiger bush") and sheetflow plains—a regional mapping approach: Australian Journal of Earth Sciences, v. 46, p. 53–60.
- Welsh, J.E., and Bissell, H.J., 1979, The Mississippian and Pennsylvanian (Carboniferous) Systems in the United States: U.S. Geological Survey Professional Paper 1110-Y, 35 p.
- Welsh, J.E., and James, A.H., 1961, Pennsylvanian and Permian stratigraphy of the central Oquirrh Mountains, Utah, *in* Cook, D.R., editor, Geology of the Bingham mining district and northern Oquirrh Mountains: Utah Geological Society Guidebook to the Geology of Utah, no. 16, p. 1–16.
- Yonkee, W.A., and Weil, A.B., 2011, Evolution of the Wyoming salient of the Sevier fold-thrust belt, northern Utah to western Wyoming, *in* Sprinkel, D.A., Yonkee, W.A., and Chidsey, T.C., Jr., editors, Sevier thrust belt—northern and central Utah and adjacent areas: Utah Geological Association Publication 40, p. 1–56.
- Zoback, M.L., 1983, Structure and Cenozoic tectonism along the Wasatch fault zone, Utah: Geological Society of America Memoir 157, p. 3–27.

PHOTO GALLERY



View northwest of the Old River Bed (broad swale in center of photo), with northern Dugway Range (left) and Granite Peak (right) in background.



View of Upper and Middle Cambrian formations on the east flank of Camels Back Ridge, includes from top to bottom Notch Peak Formation, Orr Formation, Lamb Dolomite.



Southern Cedar Mountains with view to the east of lava flows and other volcanic rocks (unit Tac) in foreground and White Rock (unit Tid) in middle ground.



 $\textit{View southeast of Little Granite Mountain (unit \ \textsf{Tid}) with well-developed \textit{Provo shoreline notch near middle and lower part of mountain.} \\$



View southwest of Camels Back Ridge.



Southwest margin of Cedar Mountains with Devils postpile (unit Tiac) and co-author Charles (Jack) Oviatt.



View south of southern Cedar Mountains from near Tabbys Peak. The rocks here are predominantly Oquirrh Group strata and Tertiary volcanic rocks.



View west of the southern Cedar Mountains, mudflats, and Granite Peak.



View northeast of Tabbys Peak (unit Tiac) and Rydalch Canyon of the southern Cedar Mountains.



View northwest of the southern Cedar Mountains near Cane Springs with volcanic rocks (unit Tac) and underlying Oquirrh Group strata.



Volcanic rocks above (unit Tac) and Oquirrh Group strata below, near Cane Springs, southern Cedar Mountains.



View southwest of part of Wig Mountain (foreground), mudflats and Granite Peak (middle ground), and northern Dugway Range and Deep Creek Mountains (background).



View of dune field (unit Qed) on west side of southern Cedar Mountains.



Beds of Oquirrh Group, Butterfield Peaks Formation in Wildcat Canyon, southern Cedar Mountains.